DISPLACEMENT TRACKING MATRIX IDP SHELTER ARRANGEMENT

IRAQ IDP CRISIS - JANUARY 2014 TO 10 NOVEMBER 2016

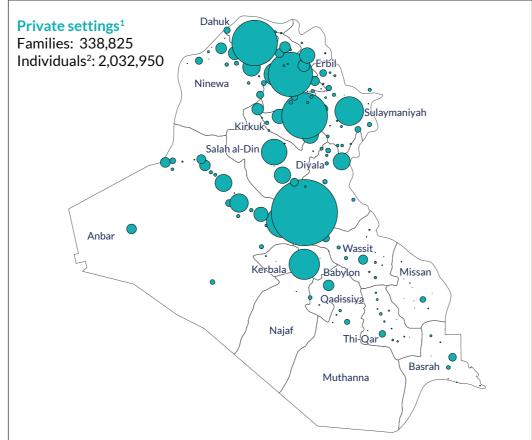
provide accurate data about the IDP population vember 2016, the DTM identified 3,113,958 interin Iraq. Data is collected by Rapid Assessment and nally displaced individuals (518,993 families). This Response Teams (RART), composed of 110 staff maps shows the sizes of IDP population residing in on the entire Iraqi territory. Data is gathered via a 3 main shelter categories (private, critical, camp network of over 4,000 key informants.

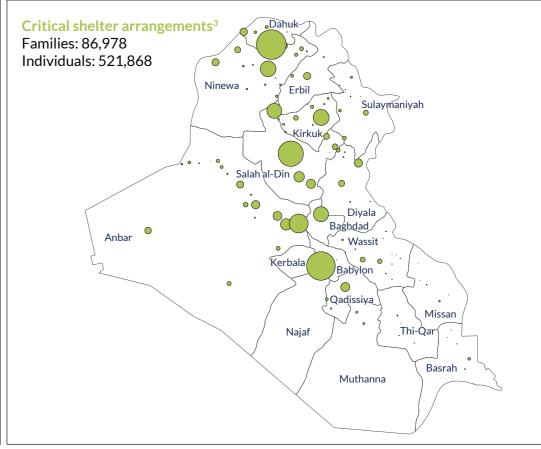
IOM's DTM aims to monitor displacement and From the start of January 2014 through 10 Noplus unknown).



NUMBER OF IDP FAMILIES BY SHELTER TYPES

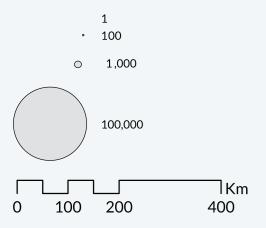
				,
Governorate	Private Settings	Critical Shelter	Camp	Unknown
Anbar	40,415	13,678	16,810	-
Babylon	6,772	1,288	-	-
Baghdad	65,121	3,458	2,865	13
Basrah	1,509	197	-	-
Dahuk	28,213	12,581	25,284	-
Diyala	9,850	1,600	1,724	120
Erbil	52,548	948	7,497	-
Kerbala	5,245	4,479	1,300	-
Kirkuk	41,730	5,115	4,802	8,640
Missan	689	95	109	-
Muthanna	674	153	-	-
Najaf	4,311	8,063	691	-
Ninewa	27,807	10,808	14,731	3,334
Qadissiya	2,371	1,638	-	-
Salah al-Din	25,397	21,145	786	733
Sulaymaniyah	21,653	744	3,749	-
Thi-Qar	1,312	53	-	-
Wassit	3,208	935	-	2
Total	338,825	86,978	80,348	12,842
PERCENTAGE	65%	17%	15%	2%





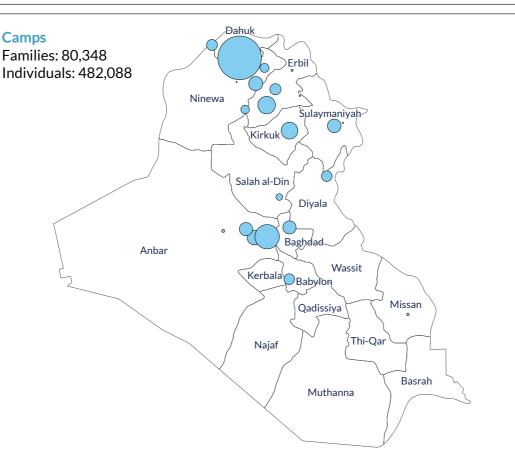
LEGEND

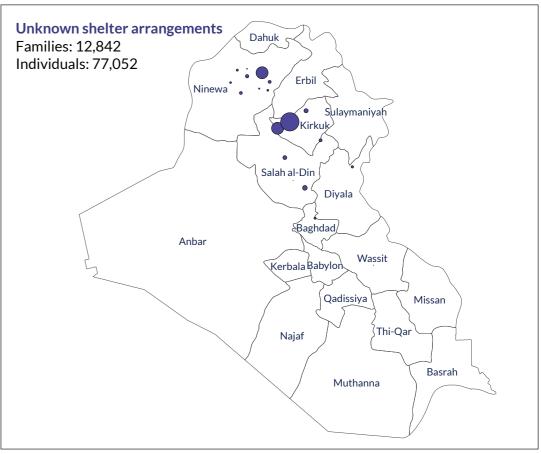
IDP families by location



Sources: Thematic data; IOM DTM as of 04/08/2015. Administrative data: OCHACOD. This map is for illustration purposes only. Names and boundaries on this map do not imply official endorsement or acceptance by IOM.

#http://iomiraq.net/dtm-page @iraqdtm@iom.int





¹Private Settings include: Rented Houses; Hotels/ Motels; with Host Community. ²Total individuals are estimated by multiplying total families by 6, the average size of an Iraqi family ³Critical Shelter Arrangements include: Informal Settlements; Religious Buildings; Schools; Unfinished and Abandoned Buildings; and Other Formal Settlements.