DISPLACEMENT TRACKING MATRIX IDP SHELTER ARRANGEMENT

IRAQ IDP CRISIS - JANUARY 2014 TO 17 AUGUST 2016

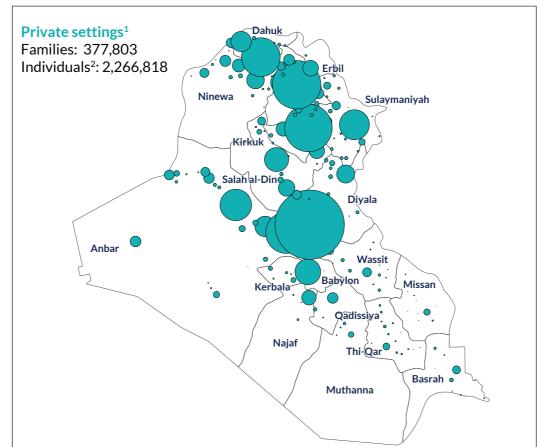
provide accurate data about the IDP population 2016, the DTM identified 3,344,154 internally disin Iraq. Data is collected by Rapid Assessment and placed individuals (557,359 families). This maps Response Teams (RART), composed of 110 staff shows the sizes of IDP population residing in 3 on the entire Iraqi territory. Data is gathered via a main shelter categories (private, critical, camp plus network of over 4,000 key informants.

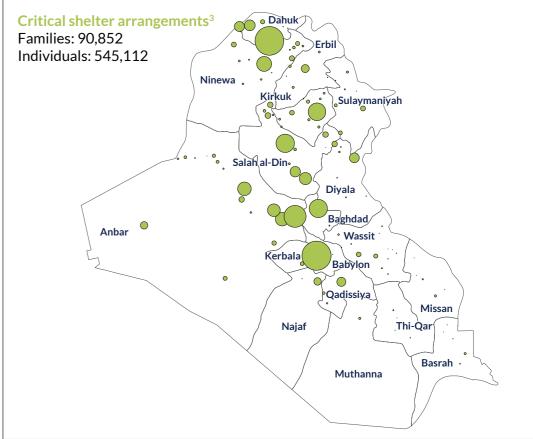
IOM's DTM aims to monitor displacement and From the start of January 2014 through 17 August unknown).



NUMBER OF IDP FAMILIES BY SHELTER TYPES

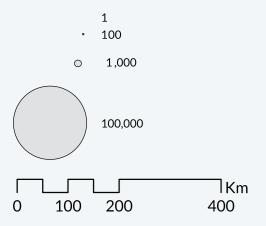
Governorate	Private Settings	Critical Shelter	Camp	Unknown
Anbar	65,124	19,211	20,178	-
Babylon	7,383	1,336	-	-
Baghdad	71,896	5,004	2,591	7
Basrah	1,526	138	54	-
Dahuk	26,919	14,483	24,862	-
Diyala	10,486	2,178	1,971	120
Erbil	57,657	1,247	6,884	-
Kerbala	5,367	4,710	1,300	-
Kirkuk	45,155	6,052	3,492	8,640
Missan	763	140	104	-
Muthanna	708	93	-	-
Najaf	3,727	9,382	-	-
Ninewa	26,085	9,614	10,128	3,384
Qadissiya	2,381	1,626	-	-
Salah al-Din	24,838	13,973	729	533
Sulaymaniyah	23,192	755	3,725	-
Thi-Qar	1,433	44	-	-
Wassit	3,163	866	-	2
Total	377,803	90,852	76,018	12,686
PERCENTAGE	68%	16%	14%	2%





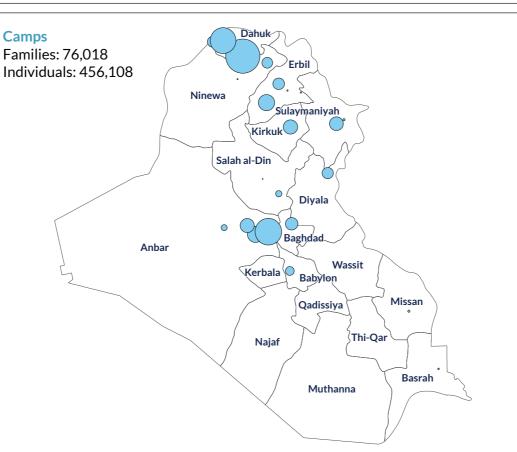
LEGEND

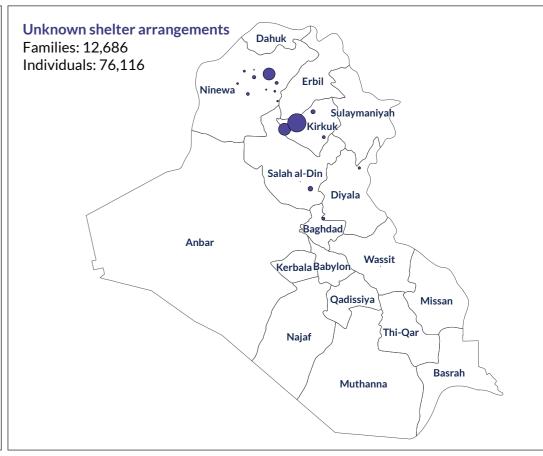
IDP families by location



Sources: Thematic data; IOM DTM as of 04/08/2015. Administrative data: OCHACOD. This map is for illustration purposes only. Names and boundaries on this map do not imply official endorsement or acceptance by IOM.

#http://iomiraq.net/dtm-page @iraqdtm@iom.int





¹Private Settings include: Rented Houses; Hotels/ Motels; with Host Community. ²Total individuals are estimated by multiplying total families by 6, the average size of an Iraqi family ³Critical Shelter Arrangements include: Informal Settlements; Religious Buildings; Schools; Unfinished and Abandoned Buildings; and Other Formal Settlements.