DISPLACEMENT TRACKING MATRIX IDP SHELTER ARRANGEMENT

IRAQ IDP CRISIS - JANUARY 2014 TO 7 JANUARY 2016

IOM's DTM aims to monitor displacement and provide accurate data about the IDP population in Iraq. Data is collected by Rapid Assessment and Response Teams (RART), composed of 140 staff on the entire Iraqi territory. Data is gathered via a network of over 1,300 key informants.

From the start of January 2014 through 07 January 2016, the DTM identified 3,290,310 internally displaced individuals (548,385 families). This maps shows the sizes of IDP population residing in 3 main shelter categories (private, critical, camp plus unknown).

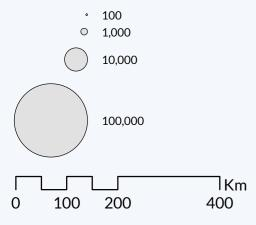


NUMBER OF IDP FAMILIES BY SHELTER TYPES

Governorate	Private Settings	Critical Shelter	Camp	Unknown
Anbar	67,775	22,573	4,902	-
Babylon	8,481	1,499	-	-
Baghdad	92,135	5,161	2,356	7
Basrah	1,587	105	116	-
Dahuk	27,757	16,014	24,514	-
Diyala	11,784	3,610	2,233	196
Erbil	53,405	2,300	2,984	-
Kerbala	5,008	4,979	1,200	-
Kirkuk	45,917	5,888	2,497	8,640
Missan	894	131	91	-
Muthanna	896	100	-	-
Najaf	3,451	9,609	-	-
Ninewa	20,219	8,854	9,625	2,610
Qadissiya	2,424	1,662	-	-
Salah al-Din	18,664	9,754	-	418
Sulaymaniyah	23,119	515	3,577	140
Thi-Qar	1,425	56	16	-
Wassit	3,649	861	-	2
TOTAL	388,590	93,671	54,111	12,013
PERCENTAGE	71%	17%	10%	2%

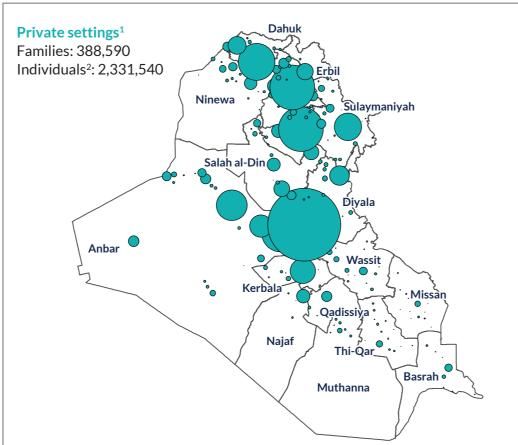
LEGEND

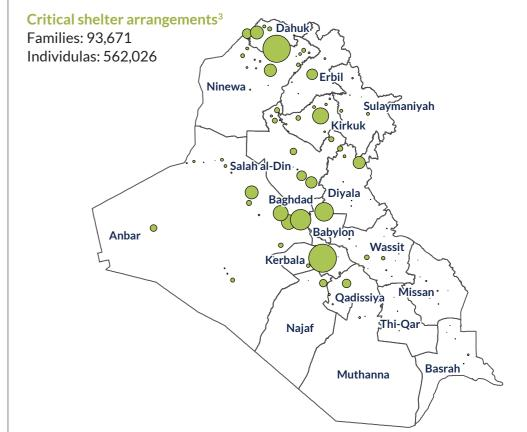
IDP families by location

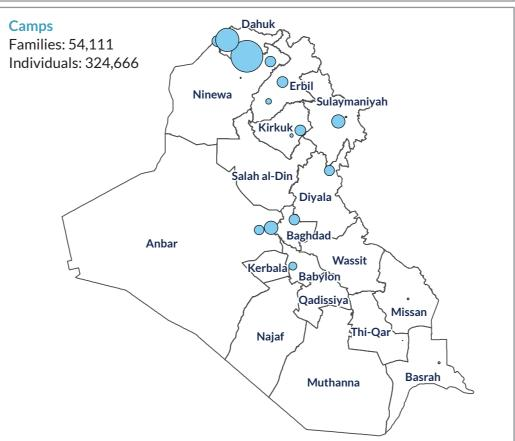


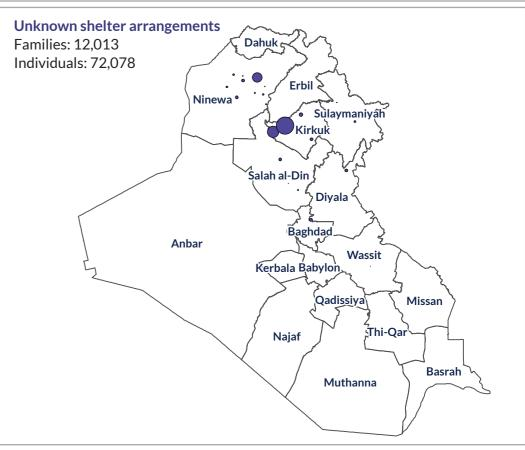
Sources:Thematic data; IOM DTM as of 2015/08/04. Administrative data: OCHA COD. This map is for illustration purposes only. Names and boundaries on this map do not imply official endorsement or acceptance by IOM.

#http://iomiraq.net/dtm-page @iraqdtm@iom.int









¹Private Settings include: Rented Houses; Hotels/ Motels; with Host Community. ²Total individuals are estimated by multiplying total families by 6, the average size of an Iraqi family ³Critical Shelter Arrangements include: Informal Settlements; Religious Buildings; Schools; Unfinished and Abandoned Buildings; and Other Formal Settlements.