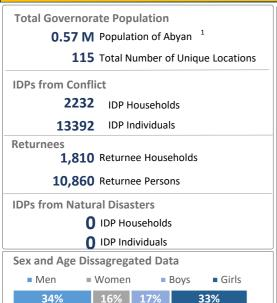
### IOM Displacement Tracking Matrix | DTM Round 18, Abyan Governorate Monitoring Sheet

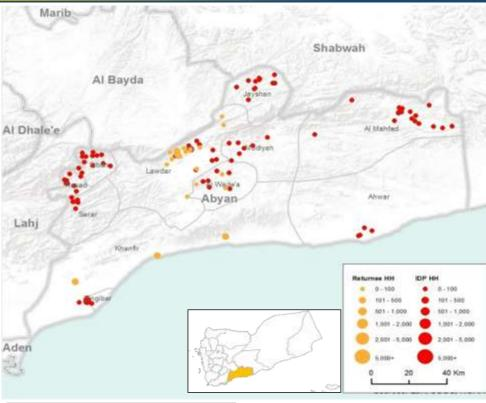


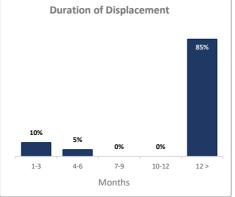


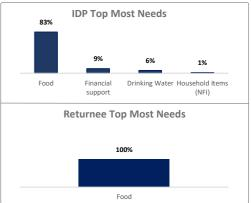
IDP Household	IDP Household Distribution Per District		
District	IDP HH in Mar	IDP HH in Abril	
Ahwar	27	27	
🖶 Al Mahfad	264	222	
👚 Al Wade'a	107	125	
Jayshan	43	43	
Khanfir	504	543	
🁚 Lawdar	278	350	
Mudiyah	35	35	
Rasad	192	192	
Sarar	114	114	
🖶 Sibah	203	200	
Zingibar	381	381	

Household Shelter	Arran	gements by	/ Location <sup>2</sup>
		IDPs (HH)	Returnees (HH)
School Buildings		2	-
Health Facilities	H	0	-
Religious Buildings	<b>^</b>	0	-
Other Private Building		5	-
Other Public Building		15	-
Settlements (Grouped of Families) Urban and Rural	Ш	31	-
Isolated/ dispersed settlements (detatched from a location)		32	-
Rented Accomodation	<b>(\$)</b>	788	-
Host Families Who are Relatives (no rent fee)		1358	70
Host Families Who are not Relatives (no rent fee)		0	-
Second Home	- <u>^</u>	1	-
Unknown		0	-
Original House of Habitual Residence			1,740

R	Returnee Household Distribution Per District			
	District	Returnee HH in Mar	Returnee HH in Abril	
	Al Wade'a	130	130	
	Khanfir	1,240	1,240	
*	Lawdar	424	440	







# IOM Displacement Tracking Matrix | DTM Round 18, Aden Governorate Monitoring Sheet

30%

**April - 2017** 

34%

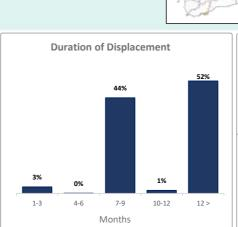


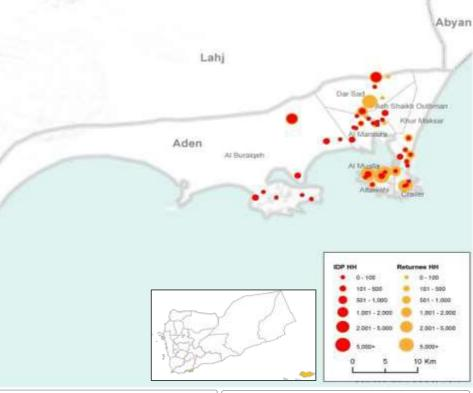
Total Governorate Population		
<b>0.93 M</b> Population of Aden <sup>1</sup>		
<b>64</b> Total Number of Unique Locations		
IDPs from Conflict		
7,050 IDP Households		
42,300 IDP Individuals		
Returnees 55,444 Returnee Households		
332,664 Returnee Persons		
IDPs from Natural Disasters		
<ul> <li>IDP Households</li> </ul>		
IDP Individuals		
Sex and Age Dissagregated Data		
■ Men ■ Women ■ Boys ■ Girls		

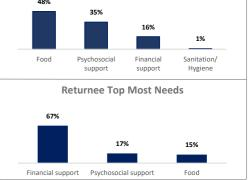
	IDP Household	Distribution P	er District
	District	IDP HH in Mar	IDP HH in Abril
*	Al Buraiqeh	2727	3011
*	Al Mansura	147	153
-	Al Mualla	144	138
*	Ash Shaikh	765	809
*	Attawahi	483	489
*	Craiter	310	403
*	Dar Sad	1551	1642
*	Khur Maksar	397	405

Household Shelter	Arran	gements by	Location 2
	_	IDPs (HH)	Returnees (HH)
School Buildings		49	-
Health Facilities	H	-	-
Religious Buildings	<b>(2)</b>	-	10
Other Private Building		540	-
Other Public Building		3	-
Settlements (Grouped of Families) Urban and Rural	Ш	289	-
Isolated/ dispersed settlements (detatched from a location)		2,380	-
Rented Accomodation	<b>(\$)</b>	2,416	3,649
Host Families Who are Relatives (no rent fee)		1,373	2,800
Host Families Who are not Relatives (no rent fee)		-	-
Second Home	·	-	-
Unknown		-	-
Original House of Habitual Residence			48,985

Returnee Household Distribution Per District			
District	Returnee HH in Mar	Returnee HH in Abril	
Al Buraiqeh	2,490	2,491	
Al Mansura	427	427	
Al Mualla	11373	11373	
Attawahi	11946	11946	
Craiter	13603	13603	
Dar Sad	9620	9620	
Khur Maksar	5984	5984	







**IDP Top Most Needs** 

### IOM Displacement Tracking Matrix | DTM Round 18, Al Bayda Governorate Monitoring Sheet

Girls 31%

April - 2017

Men



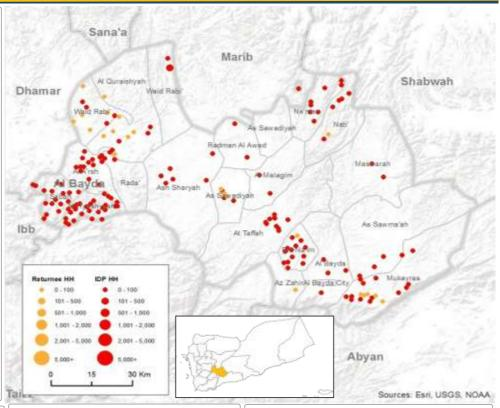
Total Governorate Population  0.76 M Population of Al Bayda <sup>1</sup>		
0.76 W Population of Al Bayda		
235 Total Number of Unique Locations		
IDPs from Conflict		
5,974 IDP Households		
35,844 IDP Individuals		
Returnees		
<b>1,210</b> Returnee Households		
7,260 Returnee Persons		
IDPs from Natural Disasters		
<ul> <li>IDP Households</li> </ul>		
<ul> <li>IDP Individuals</li> </ul>		
Sex and Age Dissagregated Data		

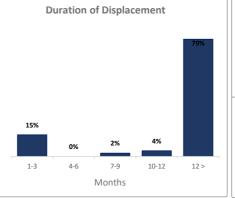
■ Women

	IDP Household	Distribution Pe	er District	_
	District	IDP HH in Mar	IDP HH in Abril	
-	Al A'rsh	349	343	
	Al Bayda	566	566	
	Al Bayda City	1022	1022	
	Al Malagim	64	64	
-	Al Quraishyah	230	256	
-	Ar Ryashyyah	344	338	
	As Sawadiyah	45	45	
- 4	As Sawma'ah	329	176	
	Ash Sharyah	118	118	
	At Taffah	52	52	
	Az Zahir	217	217	
	Dhi Na'im	185	185	
	Maswarah	13	13	
*	Mukayras	507	519	
	Na'man	84	84	
	Nati'	52	52	
-	Rada'	883	878	
	Radman Al Awad	95	95	
- +	Sabah	267	267	
-	Wald Rabi'	644		

Household Shelter	Arran	gements by	/ Location <sup>2</sup>
		IDPs (HH)	Returnees (HH)
School Buildings		51	7
Health Facilities	H	30	-
Religious Buildings	<b>©</b>	40	-
Other Private Building		371	-
Other Public Building		-	-
Settlements (Grouped of Families) Urban and Rural	Ш	85	62
Isolated/ dispersed settlements (detatched from a location)		390	25
Rented Accomodation	<b>(\$)</b>	2,343	5
Host Families Who are Relatives (no rent fee)		1,418	69
Host Families Who are not Relatives (no rent fee)		455	34
Second Home	- <u>^</u>	726	14
Unknown		65	-
Original House of Habitual Residence			994

Returnee Household Distribution Per District			
District	Returnee HH in Mar	Returnee HH in Abril	
Al Bayda City	35	35	
Al Quraishyah	408	408	
As Sawadiyah	121	121	
As Sawma'ah	0	200	
Az Zahir	8	8	
Dhi Na'im	27	27	
Mukayras	140	140	
Nati'	20	20	







### IOM Displacement Tracking Matrix | DTM Round 18, Al Jawf Governorate Monitoring Sheet

Girls

26%

**April - 2017** 



**Total Governorate Population** 0.59 M Population of Al Jawf <sup>1</sup> **157** Total Number of Unique Locations **IDPs from Conflict** 7493 IDP Households **IDP Individuals** Returnees 1,539 Returnee Households 9,234 Returnee Persons **IDPs from Natural Disasters** 200 IDP Households 1200 IDP Individuals

	IDP Household District	Distribution P	er District IDP HH in Abril
	Al Ghayl	180	180
	Al Hazm	620	620
- 👚	Al Humaydat	177	191
	Al Khalq	270	270
- +	Al Maslub	525	538
	Al Matammah	410	410
- +	Al Maton	1450	1430
-	Az Zahir	467	477
-	Bart Al Anan	1146	1171
-	Khabb wa ash Sha'af	1034	1335
-	Kharab Al Marashi	405	408
	Rajuzah	663	663

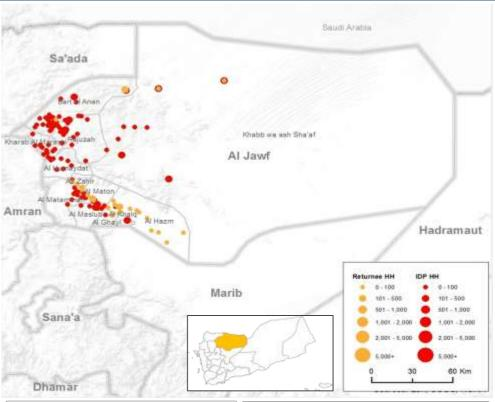
Sex and Age Dissagregated Data

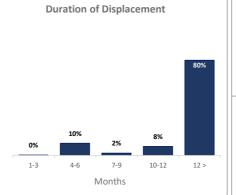
■ Women

Men

Household Shelter Arrangements by Location <sup>2</sup>			
		IDPs (HH)	Returnees (HH)
School Buildings		51	-
Health Facilities	H	24	-
Religious Buildings	<b>©</b>	287	-
Other Private Building		262	-
Other Public Building		222	-
Settlements (Grouped of Families) Urban and Rural	Ш	1334	-
Isolated/ dispersed settlements (detatched from a location)		1049	72
Rented Accomodation	<b>(\$)</b>	492	30
Host Families Who are Relatives (no rent fee)		2076	21
Host Families Who are not Relatives (no rent fee)		1651	10
Second Home	- <u>^</u>	245	36
Unknown		0	-
Original House of Habitual Residence			1,370

Returnee Household Distribution Per District			
	District	Returnee HH in Jan	Returnee HH in Feb
	Al Ghayl	55	55
	Al Hazm	645	645
*	Al Maton	300	320
	Az Zahir	171	171
	Bart Al Anan	227	227
*	Khabb wa ash	102	121







# IOM Displacement Tracking Matrix | DTM Round 18, AlDhale Governorate Monitoring Sheet

Girls 29%

April - 2017

Men



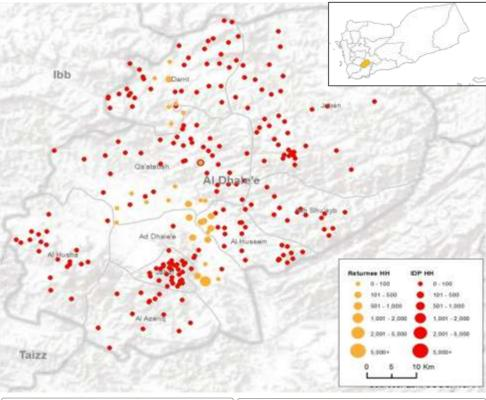
Total Governorate Population				
<b>0.72 M</b> Population of AlDhale <sup>1</sup>				
<b>261</b> Total Number of Unique Locations				
IDPs from Conflict 4,682 IDP Households				
				28,092 IDP Individuals
Returnees 5.047 Returnee Households				
30,282 Returnee Persons				
IDPs from Natural Disasters  – IDP Households				
			<ul> <li>IDP Individuals</li> </ul>	
Sex and Age Dissagregated Data				

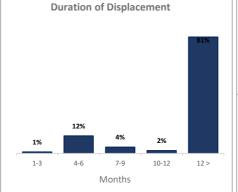
	IDP Household	Distribution Pe	r District
	District	IDP HH in Jan	IDP HH in Feb
+	Ad Dhale'e	566	549
-	Al Azariq	552	543
- 👚	Al Husha	631	637
-	Al Hussein	301	302
-	Ash Shu'ayb	181	177
-	Damt	865	956
- 46	Jahaf	458	456
ě	Juban	342	323
- i	Qa'atabah	745	739

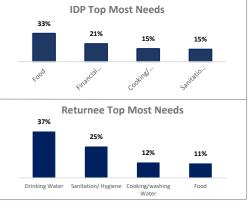
■ Women

Household Shelter Arrangements by Location <sup>2</sup>			
		IDPs (HH)	Returnees (HH)
School Buildings		35	-
Health Facilities	Ĥ	7	-
Religious Buildings	<b>©</b>	-	-
Other Private Building		141	-
Other Public Building		30	-
Settlements (Grouped of Families) Urban and Rural	Ш	24	-
Isolated/ dispersed settlements (detatched from a location)		59	-
Rented Accomodation	<b>(\$)</b>	746	22
Host Families Who are Relatives (no rent fee)		1,943	192
Host Families Who are not Relatives (no rent fee)		709	57
Second Home	- <u>^</u>	988	2,502
Unknown		-	-
Original House of Habitual Residence			2,274

	Returnee Household Distribution Per District			
District Returnee HH Jan		Returnee HH in Jan	Returnee HH in Feb	
		Ad Dhale'e Al Hussein	2,607 1,186	2,607 1,186
	•	Damt	574	640
		Qa'atabah	614	614







### IOM Displacement Tracking Matrix | DTM Round 18, AlMaharah Governorate Monitoring Sheet

**April - 2017** 

Men

34%



Total Governorate Population			
<b>0.15 M</b> Population of AlMaharah			
19 Total Number of Unique Locations			
IDPs from Conflict			
594 IDP Households			
3,564 IDP Individuals			
Returnees 2,026 Returnee Households			
12,156 Returnee Persons			
IDPs from Natural Disasters			
6 IDP Households			
36 IDP Individuals			
Sex and Age Dissagregated Data			

	IDP Household Distribution Per District		
	District	IDP HH in March	IDP HH in Apri
*	Al Ghaydah	429	430
	Al Masilah	1	1
	Hat	12	12
-	Hawf	19	20
-	Huswain	41	43
	Qishn	46	46
	Sayhut	19	19
	Shahan	29	29

■ Women

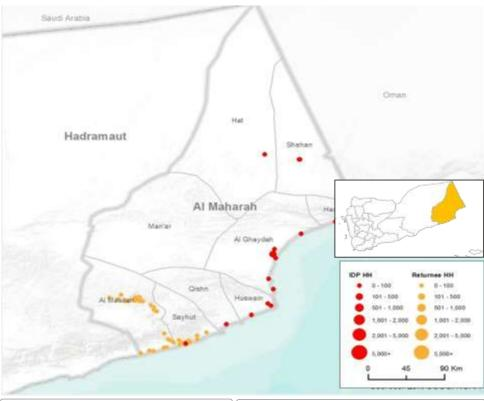
Boys

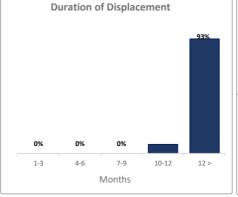
Girls

26%

Household Shelter Arrangements by Location <sup>2</sup>			
		IDPs (HH)	Returnees (HH)
School Buildings		15	-
Health Facilities	H	-	-
Religious Buildings		-	-
Other Private Building		3	-
Other Public Building		-	-
Settlements (Grouped of Families) Urban and Rural	Ш	11	-
Isolated/ dispersed settlements (detatched from a location)		44	-
Rented Accomodation	<b>(\$)</b>	499	-
Host Families Who are Relatives (no rent fee)		9	-
Host Families Who are not Relatives (no rent fee)		19	-
Second Home		-	-
Unknown		-	-
Original House of Habitual Residence			2,026

	Returnee Household Distribution Per District			
District		Returnee HH in March	Returnee HH in April	
	Al Masilah	1,543	1,543	
	Sayhut	483	483	







#### IOM Displacement Tracking Matrix | DTM Round 18, Hadramaut Governorate Monitoring Sheet

Girls

30%

**April - 2017** 

Men

34%

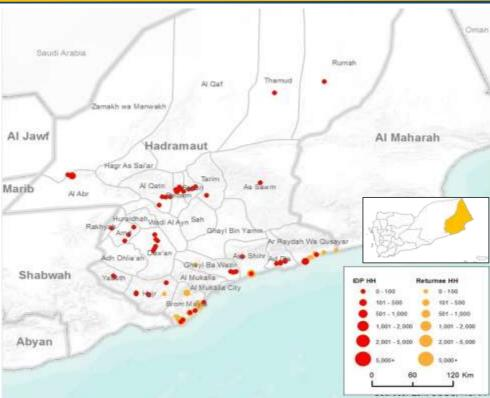




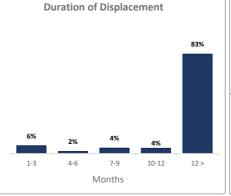
■ Women

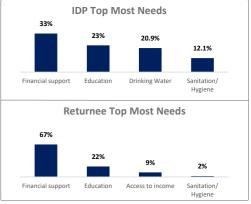
	IDP Household Distribution Per District				
	District	IDP HH in Jan	IDP HH in Feb		
	Ad Dis	91	91		
- 4	Al Abr	651	608		
-	Al Mukalla	27	172		
- 4	Al Mukalla City	576	554		
	Al Qatn	14	14		
	Amd	4	4		
	Ar Raydah Wa Qusayar	107	107		
	As Sawm	3	3		
- 👚	Ash Shihr	54	61		
- 4	Brom Mayfa	79	76		
- 4	Daw'an	30	25		
- 4	Ghayl Ba Wazir	67	66		
- +	Hajr	96	94		
	Rakhyah	1	1		
	Rumah	25	25		
	Sayun	200	200		
	Shibam	84	84		
-	Tarim	158	186		
	Thamud	34	34		
	Yabuth	9	9		

Household Shelter Arrangements by Location <sup>2</sup>			
		IDPs (HH)	Returnees (HH)
School Buildings		1	-
Health Facilities	H	2	-
Religious Buildings	<b>^</b>	-	-
Other Private Building		82	-
Other Public Building		33	-
Settlements (Grouped of Families) Urban and Rural	Ш	117	8
Isolated/ dispersed settlements (detatched from a location)		651	1
Rented Accomodation	<b>(\$)</b>	1,084	110
Host Families Who are Relatives (no rent fee)		387	106
Host Families Who are not Relatives (no rent fee)		27	56
Second Home	- <u>^</u>	28	-
Unknown		2	1
Original House of Habitual Residence			5,767



Returnee House	ehold Distribution	on Per District
District	Returnee HH in Jan	Returnee HH in Feb
Ad Dis	114	114
Al Mukalla	70	70
Al Mukalla City	1544	1545
Ar Raydah Wa	490	490
Ash Shihr	1362	1362
n Brom Mayfa	2360	2363
Ghayl Ba Wazir	80	80
🖶 Hajr	25	25





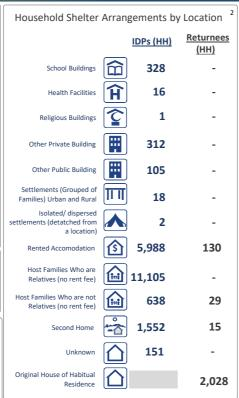
## IOM Displacement Tracking Matrix | DTM Round 18, Ibb Governorate Monitoring Sheet

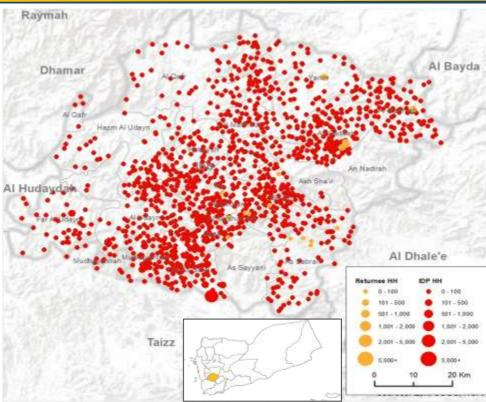
33%



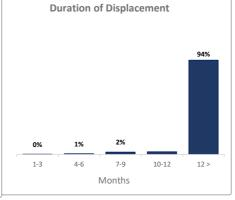
Total Governorate Population			
2.84 M	Population of Ibb	1	
1,503	1,503 Total Number of Unique Locations		
IDPs from Confli	ct		
20,194	IDP Households		
121,164	IDP Individuals		
Returnees			
2,202	Returnee Househo	olds	
13,212	Returnee Persons		
IDPs from Nat	ural Disasters		
22 IDP Households			
132 IDP Individuals			
Sex and Age Dissagregated Data			
■ Men ■ \	Women Bo	ys • Girls	

IDP Househo	old Distribution Pe	r District
District	IDP HH in March	IDP HH in April
👚 Al Dhihar	1663	1665
🖶 Al Makhad	350	347
Al Mashannah	1253	1262
Al Qafr	355	355
🛖 Al Udayn	547	663
An Nadirah	852	852
🥌 Ar Radmah	735	724
🖶 As Sabrah	675	684
🖶 As Saddahgf	1372	1350
As Sayyani	1152	1152
Ash Sha'ir	355	355
🖶 Ba'dan	1041	1039
🥌 Dhi As Sufal	4721	4699
🖶 Far Al Udayn	1016	980
🋖 Hazm Al Udayn	1239	1301
r Hubaysh	321	317
🋖 Ibb	691	702
👚 Jiblah	1303	1318
🖶 Mudhaykhirah	1848	1824
👃 Yarim	1000	986





Returnee Hous	Returnee Household Distribution Per District		
District	Returnee HH in March	Returnee HH in April	
Al Dhihar	270	270	
Al Mashannah	290	290	
Ar Radmah	150	150	
As Sabrah	198	198	
As Saddahgf	350	350	
Ba'dan	120	120	
Ibb	499	499	
Jiblah	45	45	





# IOM Displacement Tracking Matrix | DTM Round 18, Lahi Governorate Monitoring Sheet

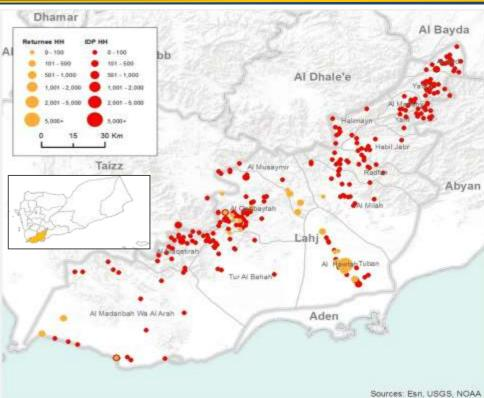
32%



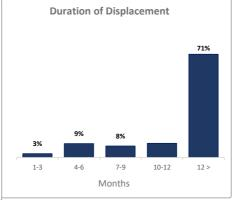
Total Governora	te Populatio	n	
0.98 M	Population of	Lahj <sup>1</sup>	
282	Total Number	of Unique	Locations
IDPs from Confli	ct		
9,455	IDP Househ	olds	
56,730	IDP Individu	ıals	
Returnees 11,679	Returnee Hou	ıseholds	
70,074	Returnee Per	sons	
IDPs from Nat	ural Disas	ters	
- IDP Households			
_	IDP Indivi	duals	
Sex and Age Diss	agregated D	ata	
■ Men ■ \	Vomen	Boys	■ Girls

District	IDP HH in March	IDP HH in April
Al Hawtah	103	105
Al Had	426	426
, Al Madaribah Wa Al Arah	1572	1564
Al Maflahy	204	204
Al Maqatirah	2109	1718
Al Milah	99	99
Al Musaymir	95	95
Al Qabbaytah	2769	2769
Habil Jabr	48	48
<ul> <li>Halimayn</li> </ul>	35	38
Radfan	146	142
Tuban	1373	1377
Tur Al Bahah	658	687
Yafa'a	111	110
Yahr	60	73

Household Shelter	Arrang	gements by	/ Location <sup>2</sup>
		IDPs (HH)	Returnees (HH)
School Buildings		68	15
Health Facilities	H	32	15
Religious Buildings		44	-
Other Private Building		80	-
Other Public Building		293	16
Settlements (Grouped of Families) Urban and Rural	Ш	296	-
Isolated/ dispersed settlements (detatched from a location)		101	-
Rented Accomodation	<b>(\$)</b>	1,964	26
Host Families Who are Relatives (no rent fee)		3,315	2
Host Families Who are not Relatives (no rent fee)		2,478	89
Second Home	- <u>^</u>	784	77
Unknown		-	-
Original House of Habitual Residence			11,439



Returnee Household Distribution Per District			
District F	Returnee HH in March	Returnee HH in April	
Al Hawtah	8,340	8,340	
Al Madaribah Wa Al	537	537	
Al Milah	63	63	
Al Musaymir	900	900	
Al Qabbaytah	222	224	
Tuban	1615	1615	





## IOM Displacement Tracking Matrix | DTM Round 18, Shabwah Governorate Monitoring Sheet

29%

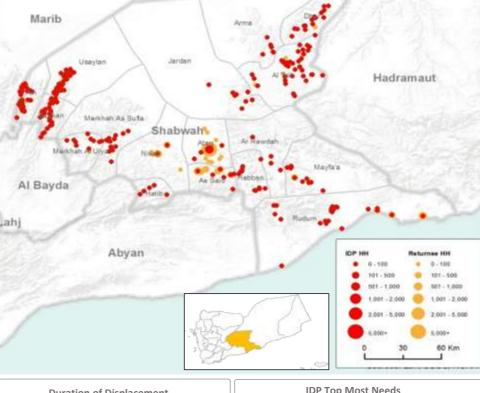


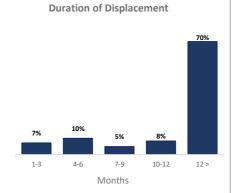
Total Governorate Population		
0.63 M Population of Shabwah		
334 Total Number of Unique Locations		
IDPs from Conflict		
<b>2,941</b> IDP Households		
17,646 IDP Individuals		
Returnees		
11,211 Returnee Households		
<b>67,266</b> Returnee Persons		
IDPs from Natural Disasters		
332 IDP Households		
1,992 IDP Individuals		
Sex and Age Dissagregated Data		
■ Men ■ Women ■ Boys ■ Girls		

District	IDP HH in March	IDP HH in April
2.0000		IDF HH III API II
Ain Ain	277	281
🌡 Al Talh	134	133
Ar Rawdah	39	39
Arma	14	14
As Said	208	217
Ataq	588	588
Bayhan	305	308
<b>D</b> har	128	130
Habban	120	120
Hatib	31	31
Jardan	30	25
Mayfa'a	130	130
Merkhah Al Ulya	59	59
Merkhah As Sufla	170	170
Nisab	56	56
Rudum	218	218
Usaylan	731	754

Household Shelter	Arrang	gements by	/ Location <sup>2</sup>
		IDPs (HH)	Returnees (HH)
School Buildings		14	-
Health Facilities	H	5	-
Religious Buildings	<b>©</b>	13	-
Other Private Building		454	16
Other Public Building		46	-
Settlements (Grouped of Families) Urban and Rural	Ш	172	-
Isolated/ dispersed settlements (detatched from a location)		175	-
Rented Accomodation	<b>(\$)</b>	524	41
Host Families Who are Relatives (no rent fee)		1,344	72
Host Families Who are not Relatives (no rent fee)		338	76
Second Home	·-	183	27
Unknown		5	-
Original House of Habitual Residence			10,979

Returnee Household Distribution Per District			
District	Returnee HH in March	Returnee HH in April	
Ain	37	37	
Al Talh	75	75	
Ar Rawdah	2	2	
As Said	2296	2296	
Ataq	6115	6115	
Bayhan	15	15	
Dhar	69	69	
Habban	8	8	
Hatib	9	9	
Mayfa'a	219	219	
Merkhah Al Ulya	31	31	
Merkhah As Sufla	25	25	
Nisab	107	107	
Rudum	112	112	
Usaylan	110	104	







# IOM Displacement Tracking Matrix | DTM Round 18, Taizz Governorate Monitoring Sheet



<b>Total Governorate Population</b>						
<b>3.18 M</b> Population of Taizz <sup>1</sup>						
<b>771</b> Total Number of Unique Locations						
IDPs from Conflict						
47,817 IDP Households						
286,902 IDP Individuals						
Returnees 13,823 Returnee Households						
82,938 Returnee Persons						
IDPs from Natural Disasters						
- IDP Households						
- IDP Individuals						
Sex and Age Dissagregated Data						
■ Men ■ Women ■ Boys ■ Girls						
200/ 100/ 100/ 2/0/						

	IDP Household Distribution Per District					
	District	IDP HH in March	IDP HH in April			
ä	Al Mukha	1501	530			
÷	Al Ma'afer	2069	2186			
ä	Al Mawasit	1600	1506			
ě	Al Misrakh	247	322			
*	Al Mudhaffar	1602	1757			
٠	Al Qahirah	1516	1538			
æ	Al Wazi'iyah	662	354			
	As Silw	1103	1103			
٠	Ash Shamayatayn	5774	5850			
*	At Ta'iziyah	1692	2267			
÷	Dhubab	5800	3269			
	Dimnat Khadir	5968	5968			
æ	Hayfan	4507	4376			
a	Jabal Habashy	2955	2929			
*	Maqbanah	2824	3007			
	Mashra'a Wa Hadnan	531	531			
٠	Mawiyah	1127	1300			
٠	Mawza	1762	1612			
*	Sabir Al Mawadim	1657	1678			
÷	Salh	2089	2055			
٠	Sama	514	567			
÷	Shara'b Ar Rawnah	1249	1229			
-	Shara'h As Salam	1002	1002			

Household Shelter Arrangements by Location <sup>2</sup>					
	IDPs (HH)	Returnees (HH)			
	1,650	-			
Ĥ	585	-			
<b>©</b>	342	-			
	988	18			
	912	-			
П	2,085	-			
	2,172	-			
<b>(\$)</b>	6,745	499			
	19,779	-			
	6,958	23			
	5,584	591			
	17	-			
		12,692			
		1,650			

Returnee Household Distribution Per District						
District	Returnee HH in March	Returnee HH in April				
👚 Al-Mukha	1,487	2,458				
Al Misrakh	1,010	1,080				
Al Mudhaffar	3299	3594				
🁚 Al Qahirah	2901	3025				
As Silw	283	302				
🋖 Dhubab	699	2214				
Mawza	483	483				
Sabir Al	299	299				
🃤 Salh	292	368				

