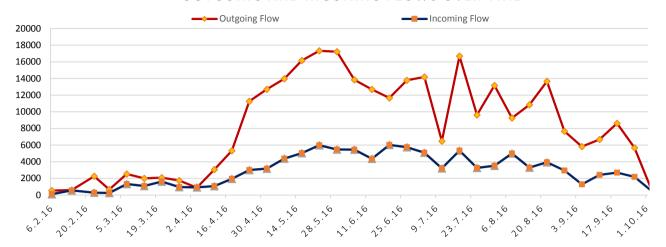
OUTGOING AND INCOMING FLOWS OVER TIME



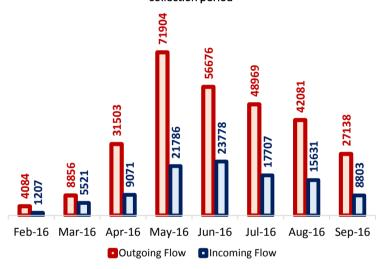
Since August 2016 the Government of Niger has been implementing stricter measures to control irregular migration of ECOWAS migrants going into Libya or Algeria without valid documentation. To this end, control operations are in place in the region of Agadez with security forces controlling and turning back vehicles transporting migrants irregularly.

The presence of migrants at the flow monitoring points of Arlit and Séguédine has decreased following these measures with a marked decrease of migrants leaving Niger for Algeria or Libya.

However given the vastness of the desert terrain in the Agadez region it is quite well established that migrants go around the official border points and towns in the Agadez region leading to much more dangerous crossings of the desert. This is most likely what accounts for the continued but decreased departures from Séguédine primarily. There was a decrease in 40% of migrant departures from Séguédine to Libya between August and September. There was also a decrease by 50% of arrivals to Séguédine from Libya in the same time period.

The main nationalities going through the flow monitoring points remain the same nationalities that are usually present. Nigeriens are one of the main outgoing nationalities but they aim to work temporarily in Libya and do not intend to go further. Other nationalities are much less present in the incoming flows because mainly migrants in Libya do not return through Niger but instead attempt to continue their migration journey towards Italy.

Incoming and outgoing flows by month over entire data collection period



Main Nationalities R		Main Nationalities Recorded		
OUTGOING		INCOMING		
1 Nigeria	22%	1 Niger	67%	
2 Niger	19%	2 Nigeria	9%	
3 Gambia	15%	3 Mali	5%	
4 Senegal	13%	4 Gambia	3%	
5 Côte d'Ivoire	7%	5 Guinea	3%	
6 Guinea	7%	6 Cameroon	2%	
7 Guinea-Bissau	5%	7 Chad	1%	
8 Mali	4%	8 Liberia	1%	
9 Togo	3%	9 Côte d'Ivoire	1%	
10 Ghana	3%	10 Senegal	1%	

INTERNATIONAL ORGANIZATION FOR MIGRATION CONTACTS
Displacement Tracking Matrix

dtminger@iom.int
www.globaldtm.info/niger

IOM Information Gathering activities are supported by:

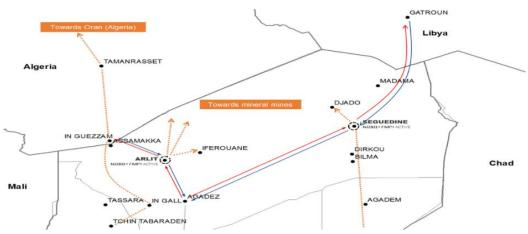




30 September 2016 01 September 2016

Flow monitoring points are placed at known migrant transit points along the Niger migratory route. Data is collected daily at FMPs to inform migrant movements and profiles. The data collected provides a snapshot of migrant movements through the region. The numbers are collected from primary sources and do not claim to reflect all migrants passing through the flow monitoring points.





COMPILED OBSERVED FLOWS THROUGH NIGER Flows through Séguédine Flows through Arlit 394715 TOTAL OBSERVED **Number of Outgoing Individuals Number of Outgoing Individuals** 19% 20% Nigerien 269533 21678 Other nationalities 81% Other nationalities 80% 291211 TOTAL OUTGOING Number of Incoming Individuals Number of Incoming Individuals 81% Nigerien 19% 77787 25717 103504 **TOTAL INCOMING** 19% Other nationalities 81% Other nationalities **Daily Migrant Flow Trend** Incoming flow Outgoing flow 8000 7000 6000 5000 4000 3000 2000 1.2.16 15.2.16 29.2.16 14.3.16 28.3.16 11.4.16

OBSERVED FLOWS THROUGH NIGER FOR REPORTING PERIOD

OUTGOING FLOW

OUTGOING RO	UTES		This reporting period	Previous month	MAIN NATIONALITIES	
Agadez →	Séguédine	→ Gatroun	24640	39361	Seguedine outflow	Arlit outflow
Agadez →	Arlit $ ightarrow$	Assamaka/In Guezzam	2498	2720	1 Nigeria	1 Niger
Total			27138	42081	2 Niger	2 Nigeria
					3 Gambia	3 Mali

INCOMING FLOW

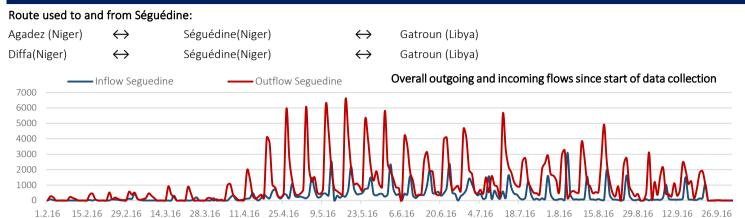
INCOMING ROUTES			This reporting period	Previous month MAIN NATIONATITIES		
Gatroun →	Séguédine	→ Agadez	5164	10858	Seguedine inflow	Arlit inflow
Assamaka/In Guezzam →	Arlit \rightarrow	Agadez	3639	4773	1 Niger	1 Niger
Total			8803	15631	2 Nigeria	2 Mali
					3 Sudan	3 Nigeria

DEMOGRAPHICS FOR REPORTING PERIOD

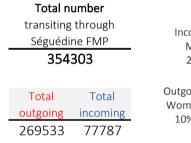
Outgoing Flow			Incoming Flow		
MEN	22386	82%	MEN	8286	94%
WOMEN	4752	18%	WOMEN	517	6%

METHODOLOGY: Sources include authorities and direct observation/interviews with passing migrants. Nationality numbers are gathered through estimation based on information given by migrants themselves and the drivers of the vehicles and should be treated as estimations/approximations only.

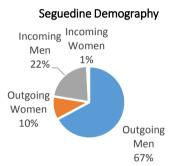
SEGUEDINE - FLOW MONITORING POINT I



Migrants leave Séguédine in organised convoys every day between Tuesday and Friday hence the peaks of daily flows.



Route used to and from Arlit:

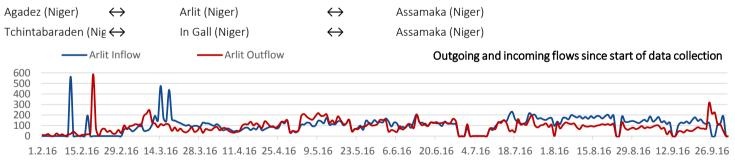


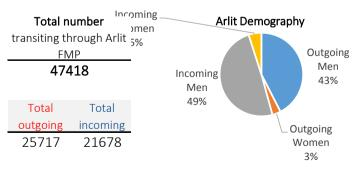
Main nationalities * recorded at FMP during all data collection period

C 4 -... 4 -1:-- -

	Segueaine	2		
Outflow	Inflow			
1 Nigeria	22%	Niger	81%	
2 Niger	19%	Nigeria	9%	
3 Gambia	15%	Mali	3%	
4 Senegal	13%	Gambia	2%	
5 Côte d'Ivoire	7%	Ghana	1%	

ARLIT - FLOW MONITORING POINT 2





Main nationalities * recorded at FMP during all data collection period

	Arli			
Outflow		Inflow		
1 Niger	20%	Niger	19%	
2 Mali	15%	Mali	13%	
3 Guinea	12%	Cameroon	11%	
4 Cameroon	11%	Guinea	11%	
5 Nigeria	10%	Nigeria	8%	

METHODOLOGY: Sources include authorities and direct observation/interviews with passing migrants. Nationality numbers are gathered through estimation based on information given by migrants themselves and the drivers of the vehicles and should be treated as estimations/approximations only.