DISPLACEMENT TRACKING MATRIX IDP SHELTER ARRANGEMENT **IRAQ IDP CRISIS - JANUARY 2014 TO 28 APRIL 2016**

network of over 1,300 key informants.

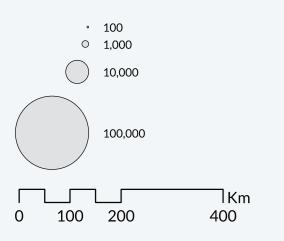
IOM's DTM aims to monitor displacement and From the start of January 2014 through 28 April provide accurate data about the IDP population 2016, the DTM identified 3,333,384 internally disin Iraq. Data is collected by Rapid Assessment and placed individuals (555,564 families). This maps Response Teams (RART), composed of 140 staff shows the sizes of IDP population residing in 3 on the entire Iraqi territory. Data is gathered via a main shelter categories (private, critical, camp plus unknown).

Critical Private Governorate Camp Unknown Settings Shelter 11,407 Anbar 66,531 19,936 Babylon 8,260 1,435 Baghdad 84,523 6,326 2,573 7 1,656 130 Basrah 50 Dahuk 27,285 14,530 24,431 11,285 1,980 140 Diyala 2,930 Erbil 56,017 3,536 2,280 Kerbala 5.516 4.708 1.250 Kirkuk 45,078 2,884 6,018 8,800 857 103 Missan 135 -952 Muthanna 100 3,687 Najaf 9,575 --24,294 9,324 9,832 2,981 Ninewa 2,396 Qadissiya 1,633 --23.255 Salah al-Din 11,308 283 Sulaymaniyah 23,038 492 3,732 262 1,494 Thi-Qar 32 14 -Wassit 3,407 874 2 -Total 389,531 91,766 61,792 12,475 PERCENTAGE 70% 17% 11% 2%

NUMBER OF IDP FAMILIES BY SHELTER TYPES

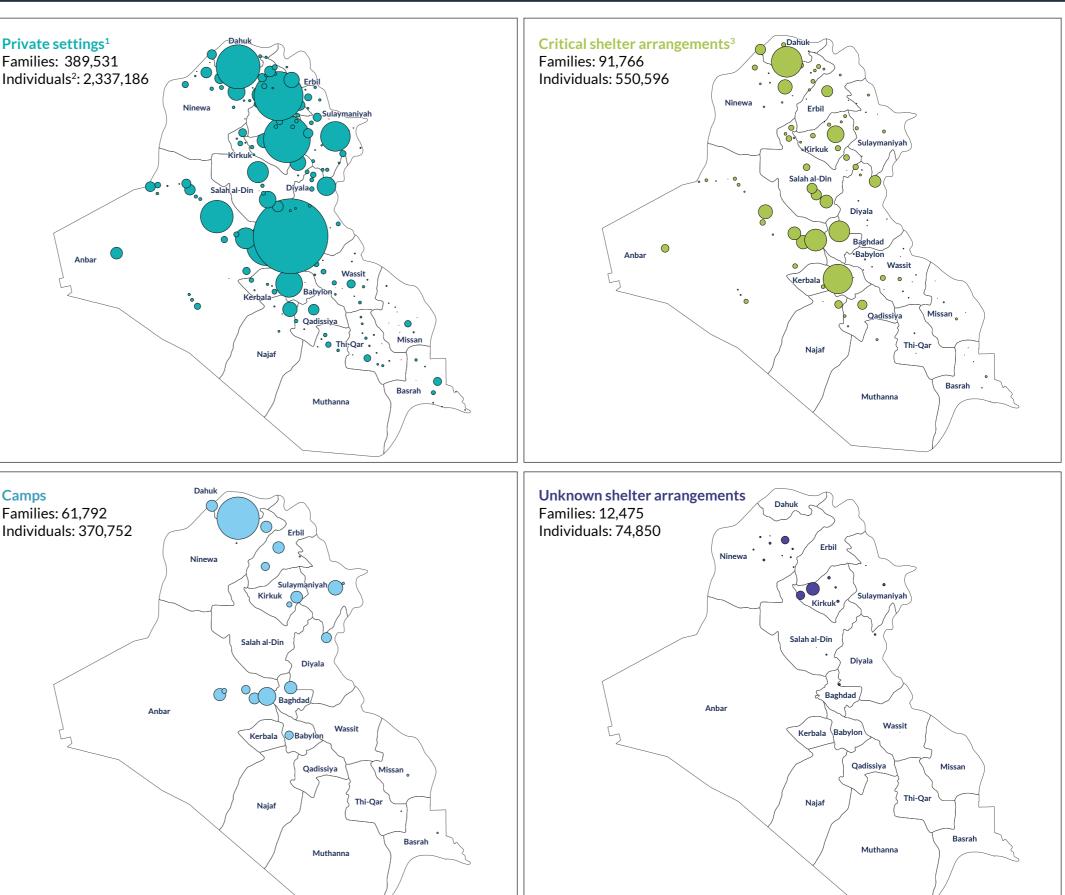
LEGEND

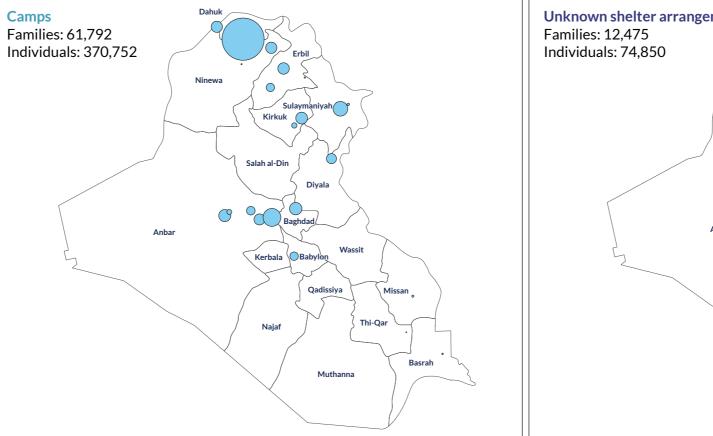
IDP families by location



Sources: Thematic data; IOM DTM as of 04/08/2015. Administrative data: OCHACOD. This map is for illustration purposes only. Names and boundaries on this map do not imply official endorsement or acceptance by IOM.

@http://iomirag.net/dtm-page @iragdtm@iom.int





¹Private Settings include: Rented Houses; Hotels/ Motels; with Host Community. ²Total individuals are estimated by multiplying total families by 6, the average size of an Iraqi family ³Critical Shelter Arrangements include: Informal Settlements; Religious Buildings; Schools; Unfinished and Abandoned Buildings; and Other Formal Settlements.

