DISPLACEMENT TRACKING MATRIX IDP SHELTER ARRANGEMENT

IRAQ IDP CRISIS - JANUARY 2014 TO 22 JULY 2016

provide accurate data about the IDP population 2016, the DTM identified 3,369,252 internally disin Iraq. Data is collected by Rapid Assessment and placed individuals (561,542 families). This maps Response Teams (RART), composed of 110 staff shows the sizes of IDP population residing in 3 on the entire Iraqi territory. Data is gathered via a main shelter categories (private, critical, camp plus network of over 4,000 key informants.

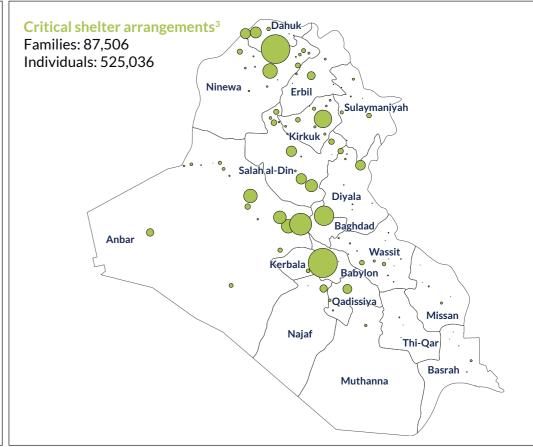
IOM's DTM aims to monitor displacement and From the start of January 2014 through 22 July unknown).



NUMBER OF IDP FAMILIES BY SHELTER TYPES

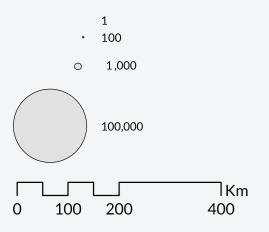
		ſ		
Governorate	Private Settings	Critical Shelter	Camp	Unknown
Anbar	65,456	19,211	21,316	-
Babylon	8,119	1,434	-	-
Baghdad	78,836	5,463	2,644	7
Basrah	1,600	137	54	-
Dahuk	26,938	14,554	24,887	-
Diyala	10,516	2,200	1,971	120
Erbil	58,549	1,165	5,503	-
Kerbala	5,426	4,637	1,300	-
Kirkuk	45,465	6,092	3,446	8,640
Missan	762	139	104	-
Muthanna	822	124	-	-
Najaf	3,658	9,510	-	-
Ninewa	25,881	9,556	10,048	3,186
Qadissiya	2,383	1,627	-	-
Salah al-Din	23,496	10,015	729	568
Sulaymaniyah	23,148	731	3,718	7
Thi-Qar	1,484	39	14	-
Wassit	3,233	872	-	2
Total	385,772	87,506	75,734	12,530
PERCENTAGE	69%	16%	13%	2%

Private settings¹ Families: 385,772 Individuals²: 2,314,632 Ninewa Sulaymaniyah Salah al-Dino Diyala Wassit Basrah • Muthanna



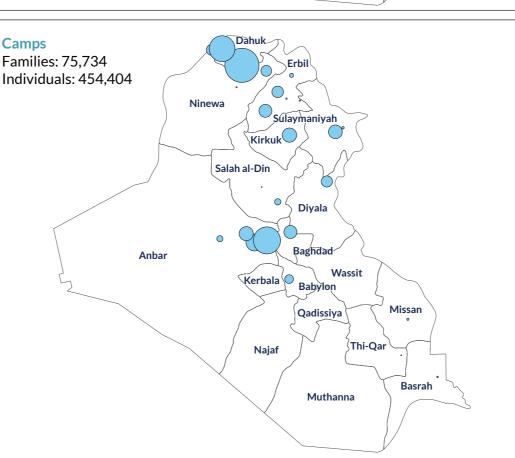
LEGEND

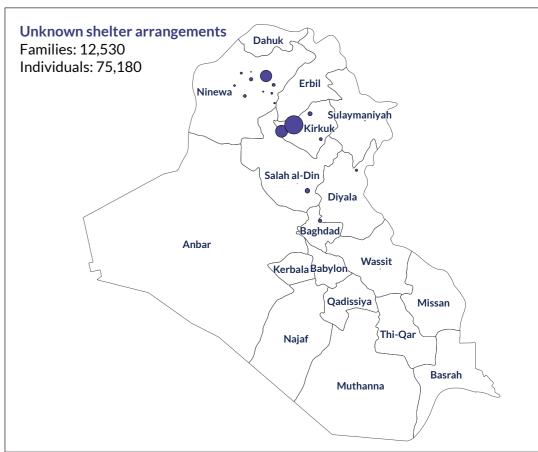
IDP families by location



Sources: Thematic data; IOM DTM as of 04/08/2015. Administrative data: OCHACOD. This map is for illustration purposes only. Names and boundaries on this map do not imply official endorsement or acceptance by IOM.

#http://iomiraq.net/dtm-page @iraqdtm@iom.int





¹Private Settings include: Rented Houses; Hotels/ Motels; with Host Community. ²Total individuals are estimated by multiplying total families by 6, the average size of an Iraqi family ³Critical Shelter Arrangements include: Informal Settlements; Religious Buildings; Schools; Unfinished and Abandoned Buildings; and Other Formal Settlements.