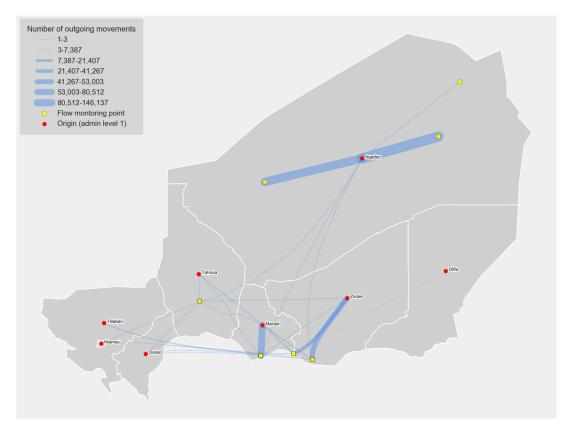


Subnational connectivity network map showing incoming flows during the period January 2017 and December 2019

This map illustrates all the outgoing movements from Niger tracked by the Displacement Tracking Matrix's Flow Monitoring project. The data comprises the period between 2 January 2017 until 31 December 2019, corresponding to 357,593 of individuals transiting through 7 flow monitoring points (yellow dots) from their admin level 1 of origin (red dots). Only geo-referenced data at admin level 1 are displayed.



Disclaimer: This map is for illustration purposes only. Names and boundaries on this map do not imply official endorsement or acceptance by IOM.

Matrix of outflows:

Most common admin levels 1 of origin by country of destination

Agadez	148695	670	80512	0	28	36	0
Diffa	0	3	0	0	0	0	0
Dosso	0	136	24	0	0	0	0
Origin (admin level 1) Maradi	0	58351	109	0	0	0	0
Origin (adr	4	145	83	0	0	0	0
Tahoua	1972	1703	1698	1186	0	0	0
Tillabéri	0	621	0	0	0	0	0
Zinder	0	61435	161	0	12	0	9
	Libya (150,671)	Nigeria (123,064)	Algeria (82,587) OO	of destina (1,186) utry of destina	Benin (40)	Cameroon (36)	Togo (9)



Subnational connectivity network map showing incoming flows during the period January 2017 and December 2019

This map illustrates all the incoming movements captured in Niger by the Displacement Tracking Matrix's Flow Monitoring project. The data comprises the period between 2 January 2017 until 31 December 2019, corresponding to 297,464 of individual movements transiting through 7 flow monitoring points (yellow dots) from their admin level 1 of origin country (red dot). Only geo-referenced data at admin level 1 are displayed.

Number of incoming movements 1-2 2-3,013 3,013-10,668 10,668-19,235 Flow montoring point Destination (admin level 1)

Disclaimer: This map is for illustration purposes only. Names and boundaries on this map do not imply official endorsement or acceptance by IOM.

Matrix of inflows:

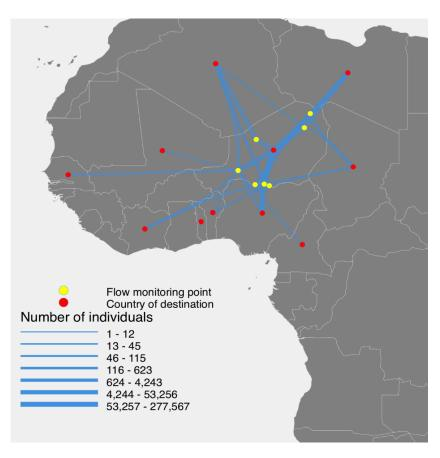
Most common admin levels 1 of destination by country of origin

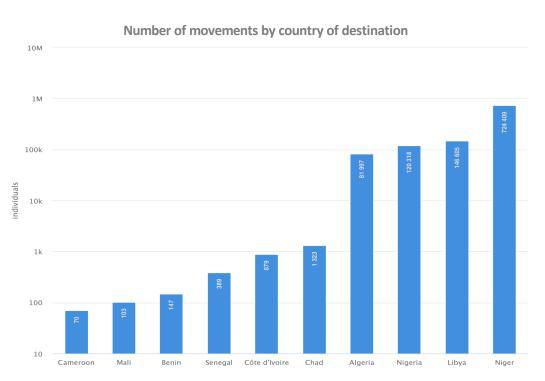
Agadez	450	82613	52443	12	46	49	37	30	25	25
Diffa	7	433	0	0	0	0	0	0	0	0
Dosso	65	0	0	0	0	0	0	0	0	0
Destination (admin level 1)	78985	0	23	0	0	0	0	0	0	0
sstination (a	91	31	82	0	0	0	0	0	0	0
Tahoua	4134	263	2565	2595	78	0	0	7	0	0
Tillabéri	2117	0	0	0	0	0	0	0	0	0
Zinder	69848	0	11	0	364	0	0	0	0	0
	Ngeria (155,697)	Libya (83,340)	Ageria (55,124)	Côte d'Ivoire (2,607)	Benin (488)	Mali (49)	Chad (37)	Cameroon (37)	Ghana (25)	Gambia (25)
Country of origin										



International connectivity network map showing incoming flows during the period September 2017 and December 2019

The map shows all the outgoing movements from Niger tracked by the Displacement Tracking Matrix's Flow Monitoring project. The data comprises the period between 1 January 2017 until 31 December, corresponding to 1,128,363 individuals transiting through 7 flow monitoring points (yellow dots) to their intended destination country (red dot).





Disclaimer: This map is for illustration purposes only. Names and boundaries on this map do not imply official endorsement or acceptance by IOM.



International connectivity network map showing incoming flows during the period January 2017 and December 2019

This map illustrates all the incoming movements to Niger tracked by the Displacement Tracking Matrix's Flow Monitoring project. The data comprises the period between 1 January 2017 until 31 December 2019, corresponding to 1,128,363 individuals transiting through 7 flow monitoring points (yellow dots) from their origin country (red dot). There are 14 origin countries including Niger.

