IOM works with national and local authorities to gain a better understanding of population movements throughout West and Central Africa. Flow Monitoring Points (FMPs) allow IOM to quantify and qualify migration flows, trends, and routes, at entry, exit, and transit points (such as border crossing posts, bus stations, rest areas, police checkpoints and reception centres). Since July 2016, several flow monitoring points have been progressively set up in important locations in Mali, such as Gao, Timbuktu, Kidal, Menaka, Mopti, Kayes, Segou, Sikasso, and Bamako, to monitor the daily movements of migrants heading to West and North African countries.

MALI



In February 2019, the average daily number of individuals observed at the Flow Monitoring Points increased by 13 per cent compared to the previous month

Nationals from Mali, Guinea, Côte d'Ivoire, Senegal and Nigeria accounted for 76 per cent of all the migrants recorded at the flow monitoring points.

Algeria, Mauritania, Niger and Burkina Faso are major transit countries for migrants after their stopover in Mali.

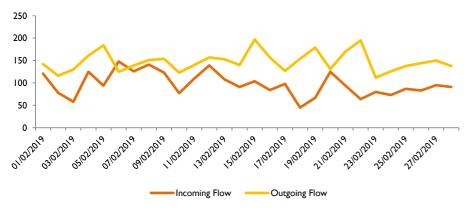
Economic migration, including but not limited to long-term migration of more than 6 months (90% of flows) and seasonal migration (9% of flows), is the main observed type of movement

DEFINITIONS USED

Incoming flows: refers to migrants who arrive at a Flow Monitoring Point with the intention of traveling further into Mali.

Outgoing flows: refers to migrants who arrive at a Flow Monitoring Point with the intention of traveling towards the outer borders of Mali.

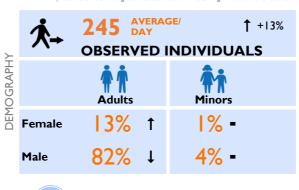
EVOLUTION OF FLOWS OF INDIVIDUALS OBSERVED IN FEBRUARY 2019(*)



(*) To avoid double counting, migrants recorded at the transit points of Bamako, Sevare, Wabaria, and Inhalid, are not included in this total. Only those recorded at entry and exit points are considered.

TRAVELERS' PROFILE

(Data obtained through direct observation and during interviews with bus drivers and bus station managers. Variations calculated from previous month's data.)

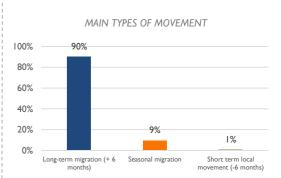


SI	43	0.770		*
\BILITII	N	0.1%	ELDERLY PERSONS	-
VER.		0%	PERSONS LIVING WITH A	_

		DISABILITY		
*	0.2%	PREGNANT WOMEN	1	+0.1%

0.2% CHILDREN UNDER 5 YEARS OLD | -0.2%

MAIN NATIONALITIES	%	VARIATION
Mali	46%	-
Guinea-Conakry	14%	-
Côte d'Ivoire	7%	-
Senegal	5%	-
Nigeria	4%	-
Other	24%	-
DESTINATION OF MIGRANTS	%	VARIATION
Mali	39%	-1%
Mauritania	22%	+2%
Algeria	22%	+1%
Niger	5%	+2%
Other	12%	-4%
	Mali Guinea-Conakry Côte d'Ivoire Senegal Nigeria Other DESTINATION OF MIGRANTS Mali Mauritania Algeria Niger	Mali 46% Guinea-Conakry 14% Côte d'Ivoire 7% Senegal 5% Nigeria 4% Other 24% DESTINATION OF MIGRANTS % Mali 39% Mauritania 22% Algeria 22% Niger 5%







NEXT DESTINATIONS OF OBSERVED MOVEMENTS BY TYPE OF MOVEMENT









FLOW MONITORING POINTS
Page 2

Most migrants travel through the capital city, Bamako, to the strategically located towns of Gao and Timbuktu, as well as through strategically located borders areas such as Benena, Gogui, and Heremakono, before heading towards Algeria, Niger, Libya, Mauritania or Morocco. Some will ultimately travel on to Europe.

Gao is an important transit point and is commonly favoured by irregular migrants for its access to routes leading to the Mediterranean.

The majority of outgoing migrants identified at the Gao and Timbuktu FMPs continue through Algeria (primarily through the Algerian towns of Tamanrasset and Bordj). Migrants transiting through Benena and Heremakono travel on to Burkina Faso, while those transiting through Gogui travel on to Mauritania.

Mali is also a transit country for incoming migrants, notably those who were unable to cross the Sahara desert and those returning to countries such as Guinea, Senegal and other countries in Sub-Saharan Africa.



33 Outgoing individuals recorded at Mali FMPs (*)

6.862 Individuals observed in total at Mali FMPs

9 Active FMPs in Mali

Following the replacement of FMP agents at Inhalid, this FMP was not fully functional during January and February 2019 and will not be included in this report.

TOTAL NUMBER OF INCOMING AND OUTGOING INDIVIDUALS AT MALI FMPS BETWEEN 1 JULY 2016 AND 28 FEBRUARY 2019 (**)

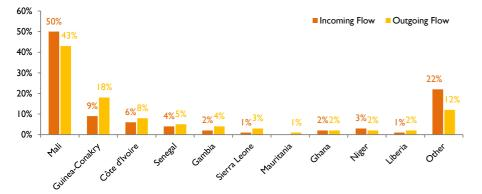


■Incoming Flow ■ Outgoing Flow

(*) To avoid double counting, migrants recorded at the transit points of Bamako, Sevare, Wabaria, and Inhalid, are not included in this total. Only those recorded at entry and exit points are considered.

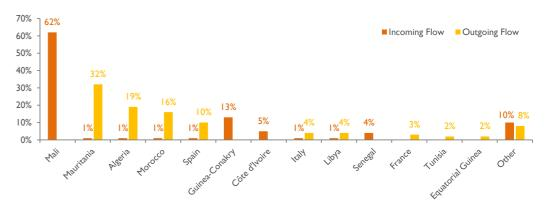
(**) The data collection on incoming flows at FMPs started in December 2016. Due to the new FMP set up since the start of June 2017, any significant deviation observed in the figures provided from that date should not be interpreted as a significant increase in migratory flows but as an increase in data collected.

MAIN NATIONALITIES OF MIGRANTS



The proportion of Malian, Guinean, and Ivorian nationals in outgoing flows has increased and now constitutes the majority of the flows, compared to previous years in which Senegalese and Gambians were the prevalent nationalities.

MAIN INTENDED DESTINATIONS



European countries represent 17 per cent of declared intended final destinations of outgoing migrants.



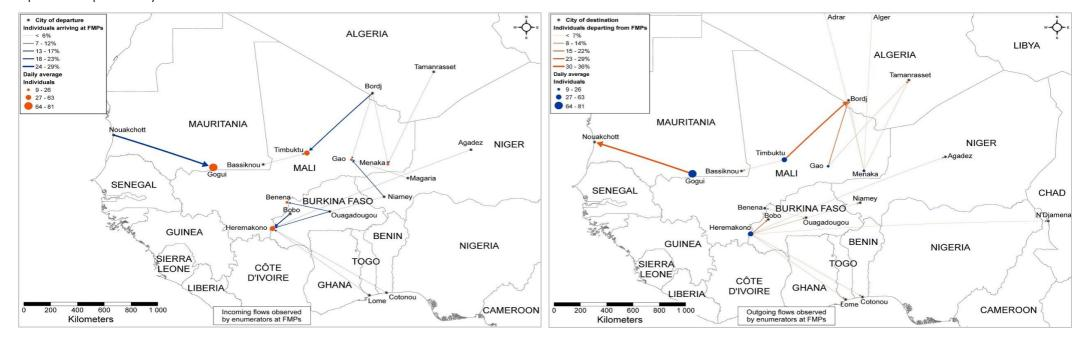




FLOW MONITORING POINTS
Page 3

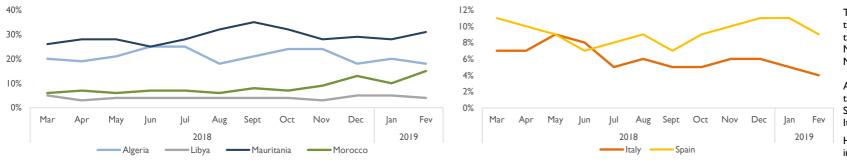
Because of the difficulties in accessing entry and exit points in the Kidal region, and because data from the Inhalid FMP alone does not accurately reflect migration flows in the Kidal region, data collected at the Inhalid FMP was not taken into consideration. To determine incoming and outcoming flows to and from Algeria, DTM used the data collected at the Gao, Timbuktu, and Ménaka FMPs where migrants headed for Algeria usually begin their journey.

As a result, the figures presented in pages one through three of this report do not include the numbers collected from the Inhalid FMP, nor do they incorporate the numbers from the Bamako, Sevare and Wabaria FMPs, which are transit points and not points of entry or exit.



Base Map Source: ESRI. This map is for illustration purposes only. The depiction and use of boundaries, geographic names, and related data shown on maps and included in this report are not warranted to be free of error nor do they imply judgment on the legal status of any territory, or any endorsement or acceptance of such boundaries by IOM.

EVOLUTION OF INTENDED FINAL DESTINATIONS BETWEEN 1 MARCH 2018 TO 28 FEBRUARY 2019



The increase in number of migrants attempting to reach Europe through Morocco rather than through Libya shows a shift from the Central Mediterranean route to the Western Mediterranean route.

At the same time, we observe an increase in the number of migrants intending to travel to Spain and a decrease in those wishing to go to Italy.

However, it should be noted that these figures indicate migrants' intentions rather than confirmed destinations



INTERNATIONAL ORGANIZATION FOR MIGRATION

obalagizi@iom.int / rodakarepcteam@iom.int - www.globaldtm.info
Credentist: When quoting, paraphrasing or in any way using the information mentioned in this report, the source needs to be
sared appropriately as follows: "Source International Organization for Mileration (IOM), fronth, weal Displacement Trackier Marrix (DTM)"





Wabaria, located at the entrance of the city of Gao, is predominantly a crossing point for migrants travelling to Gao, coming from the South and the Centre of Mali or who have transited through those areas.

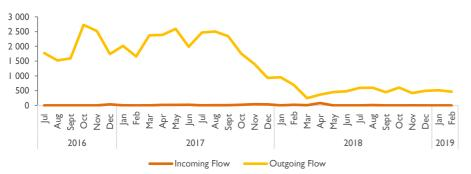
At this Flow Monitoring Point, data collectors identify migrants who wish to travel to North African and European countries. Most of them transit through Bamako to reach Gao, where they spend a couple of days before continuing their journey.

During the reporting period, the vast majority of identified migrants transiting through the Wabaria FMP were nationals of Mali, Guinea-Conakry, Côte d'Ivoire, Gambia, and Senegal.

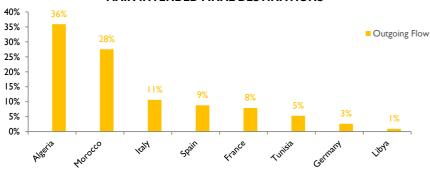
Most outgoing migrants reported Algeria as their final destination, followed by Morocco, Italy, Spain, France, and Tunisia.

During the reporting period, 454 migrants were recorded at this FMP (Incoming flow: 0; Outgoing flow: 454).

MONTHLY FLOWS OF INDIVIDUALS OBSERVED SINCE THE FMP WAS INSTALLED

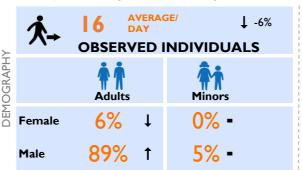


MAIN INTENDED FINAL DESTINATIONS



TRAVELERS' PROFILE

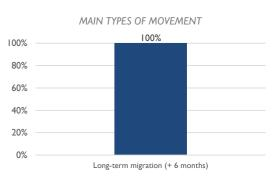
(Data obtained through direct observation and during interviews with bus drivers and bus station managers. Variations calculated from previous month's data.)

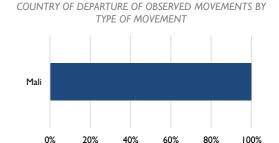


	0%	CHILDREN UNDER 5 YEARS OLD	ţ	-0.8%
N	0%	ELDERLY PERSONS	-	
	0%	PERSONS LIVING WITH A MENTAL OR PHYSICAL DISABILITY	-	
	0%	PREGNANT WOMEN	-	

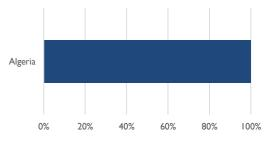
	MAIN NATIONALITIES	%	VARIATION
	Mali	30%	-
	Guinea-Conakry	23%	-8%
S	Côte d'Ivoire	13%	-2%
101	Gambia	8%	+5%
ESTINATIONS	Senegal	7%	-1%
EST	Other	19%	+6%

<			
NS A	DESTINATION OF MIGRANTS	%	VARIATION
RIGIL	Algeria	100%	-
OR	Mali	0%	-
	Other	0%	-











The FMPs are funded by the

EUROPEAN UNION

VULNERABILITIES

9



PLACE KIDAL

Place Kidal is mainly a migrant exit point for outgoing flows from Gao.

At this Flow Monitoring Point, the data collectors identify migrants who have spent a number of days in Gao in transit before traveling to predominantly North African and European countries. Incoming migrants who transit through Algeria and return to Mali or their countries of origin are also identified at this FMP.

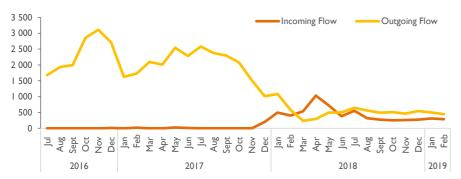
Migrants departing from Place Kidal travel mainly on board private vehicles and trucks.

During the reporting period, the vast majority of migrants identified at Place Kidal FMP were nationals of Mali, Guinea-Conakry, Côte d'Ivoire, Senegal, and Gambia.

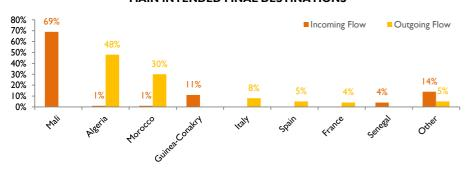
Most outgoing migrants reported Algeria as their final destination, followed by Morocco, Italy, Spain, and France.

During the reporting period, 734 migrants were recorded at this FMP (Incoming flow: 288; Outgoing flow: 456).

MONTHLY FLOWS OF INDIVIDUALS OBSERVED SINCE THE FMP WAS INSTALLED

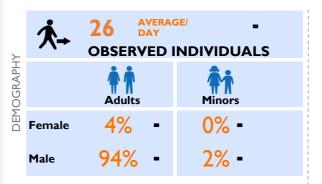


MAIN INTENDED FINAL DESTINATIONS



TRAVELERS' PROFILE

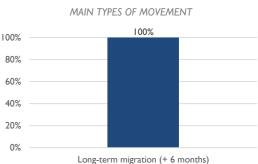
(Data obtained through direct observation and during interviews with bus drivers and bus station managers. Variations calculated from previous month's data.)



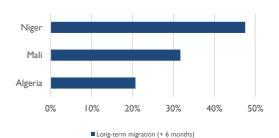
	0%	CHILDREN UNDER 5 YEARS OLD
N	0%	ELDERLY PERSONS
	0%	PERSONS LIVING WITH A MENTAL OR PHYSICAL DISABILITY
	0%	PREGNANT WOMEN

MAIN NATIONALITIES	%	VARIATION
Mali	48%	-3%
Guinea-Conakry	17%	-4%
Côte d'Ivoire	12%	+2%
Senegal	6%	-
Gambia	3%	+1%
Other	14%	+4%

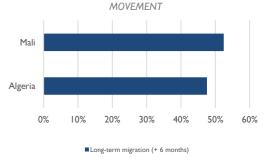
DESTINATION OF MIGRANTS	%	VARIATION
Algeria	62%	+1%
Mali	39%	+1%
Other	-1%	-2%



COUNTRY OF DEPARTURE OF OBSERVED MOVEMENTS BY



NEXT DESTINATIONS OF OBSERVED MOVEMENTS BY TYPE OF







TIMBUKTU

Page 6

The Timbuktu Flow Monitoring Point is primarily a migrant exit point for outgoing flows from Timbuktu.

At this Flow Monitoring Point, data collectors observe migrants who travel through Timbuktu before going on to North Africa and Europe.

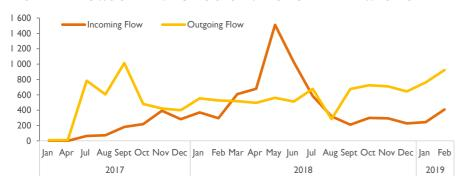
Incoming migrants who transit through Algeria and return to Mali or their countries of origin are also identified at this FMP. Some identified migrants were also going to or returning from Mauritania.

During the reporting period, the vast majority of migrants identified at Timbuktu FMP were nationals of Guinea, Mali, Gambia, Senegal, and Côte d'Ivoire.

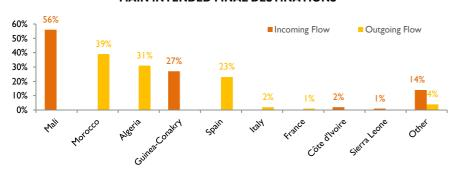
Most outgoing migrants reported either Morocco, Algeria or Spain as their intended final destination.

During the reporting period, 1,332 migrants were recorded at this FMP (Incoming flow: 409; Outgoing flow: 923).

MONTHLY FLOWS OF INDIVIDUALS OBSERVED SINCE THE FMP WAS INSTALLED

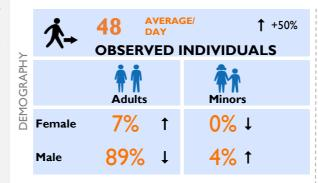


MAIN INTENDED FINAL DESTINATIONS



TRAVELERS' PROFILE

(Data obtained through direct observation and during interviews with bus drivers and bus station managers. Variations calculated from previous month's data.)



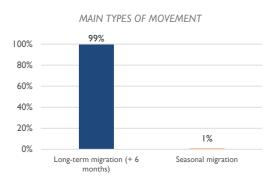
	0.4%	CHILDREN UNDER 5 YEARS OLD	1	+0.1%
N	0.4%	ELDERLY PERSONS	1	+0.1%

0%	MENTAL OR PHYSICAL DISABILITY	-

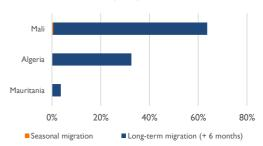
P	0.5%	PREGNANT WOMEN	1	+0.4%

MAIN NATIONALITIES	%	VARIATION
Guinea-Conakry	40%	-1%
Mali	33%	-2%
Gambia	6%	+1%
Senegal	4%	+2%
Côte d'Ivoire	3%	+1%
Other	14%	-1%

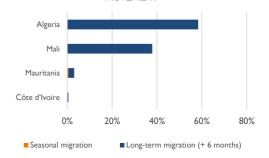
AND			
VS A	DESTINATION OF MIGRANTS	%	VARIATION
ORIGINS,	Mali	30%	+4%
OR	Algeria	67%	-6%
	Other	3%	+2%



COUNTRY OF DEPARTURE OF OBSERVED MOVEMENTS BY TYPE OF MOVEMENT



NEXT DESTINATIONS OF OBSERVED MOVEMENTS BY TYPE OF MOVEMENT







MENAKA

The Menaka Flow Monitoring Point is located in the city of Menaka, in the Menaka region.

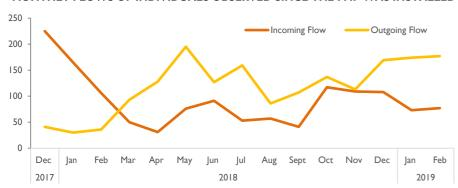
According to information received by data collectors, some migrants, following the reinforcement of security measures in Niger, cross the Menaka border from Niger into Mali in order to get to Algeria. Should this information be confirmed, it will constitute a new trend.

During the reporting period, the vast majority of migrants identified at Menaka were Malians, followed by nationals of Niger, Burkina Faso, Ghana, and Nigeria.

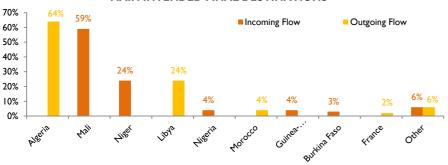
Most outgoing migrants reported either Algeria, Libya or Morocco as their intended final destination.

During the reporting period, 254 migrants were recorded at this FMP (Incoming flow: 77; Outgoing flow: 177).

MONTHLY FLOWS OF INDIVIDUALS OBSERVED SINCE THE FMP WAS INSTALLED

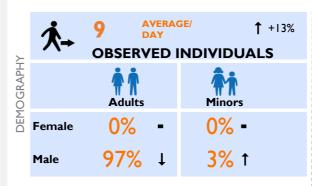


MAIN INTENDED FINAL DESTINATIONS



TRAVELERS' PROFILE

(Data obtained through direct observation and during interviews with bus drivers and bus station managers. Variations calculated from previous month's data.)



6 0%	CHILDREN UNDER 5 YEARS OLD	-
------	----------------------------	---

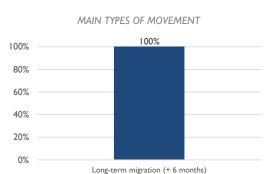


0%	PERSONS LIVING WITH A MENTAL OR PHYSICAL DISABILITY	
----	---	--

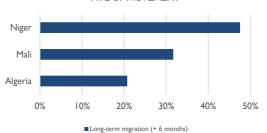


	MAIN NATIONALITIES	%	VARIATION
	Mali	43%	-
S	Niger	30%	+1%
NO!	Burkina Faso	8%	-
VA7	Ghana	7%	+2%
DESTINATIONS	Nigeria	7%	-4%
	Other	5%	+1%
QN)			

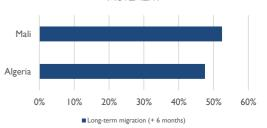
SNI	DESTINATION OF MIGRANTS	%	VARIATION
JKIG	Algeria	70%	-
	Mali	30%	-
	Other	0%	-



COUNTRY OF DEPARTURE OF OBSERVED MOVEMENTS BY TYPE OF MOVEMENT



NEXT DESTINATIONS OF OBSERVED MOVEMENTS BY TYPE OF MOVEMENT







The Sevare Flow Monitoring Point is a transit point located in Sevare town.

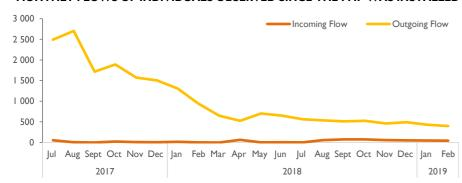
At this Flow Monitoring Point, data collectors observe migrants traveling to Gao and Timbuktu.

During the reporting period, the vast majority of migrants identified at the Sevare FMP were Guinean nationals. Nationals of other countries, including Mali, Côte d'Ivoire, Senegal, and Gambia, were also recorded.

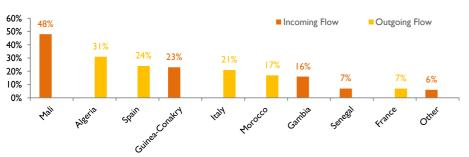
Most outgoing migrants reported Algeria as their final destination, followed by Spain, Italy, Morocco, and France.

During the reporting period, 443 migrants were recorded at this FMP (Incoming flow: 44; Outgoing flow: 399).

MONTHLY FLOWS OF INDIVIDUALS OBSERVED SINCE THE FMP WAS INSTALLED

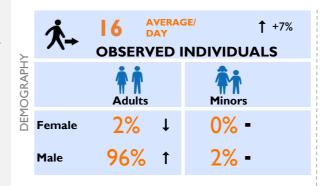


MAIN INTENDED FINAL DESTINATIONS



TRAVELERS' PROFILE

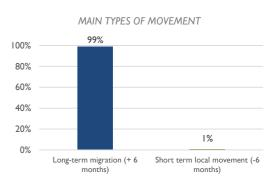
(Data obtained through direct observation and during interviews with bus drivers and bus station managers. Variations calculated from previous month's data.)



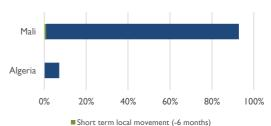
S		0%	CHILDREN UNDER 5 YEARS OLD	
BILITIE	M	0%	ELDERLY PERSONS	
VULNERABILITIE		0%	PERSONS LIVING WITH A MENTAL OR PHYSICAL DISABILITY	
>	1	0%	PREGNANT WOMEN	

	MAIN NATIONALITIES	%	VARIATION
	Guinea-Conakry	35%	-2%
S	Mali	23%	+3%
DESTINATIONS	Côte d'Ivoire	12%	+1%
\ATI	Senegal	10%	-
STIN	Gambia	7%	-
	Other	13%	-2%
2			

SNI	DESTINATION OF MIGRANTS	%	VARIATION
ORIGINS	Algeria	71%	-3%
	Niger	19%	+3%
	Mali	10%	-
	Other	0%	-

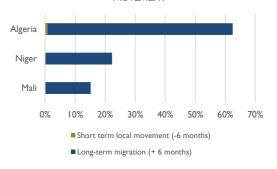






NEXT DESTINATIONS OF OBSERVED MOVEMENTS BY TYPE OF MOVEMENT

■ Long-term migration (+ 6 months)







GOGUI

The Gogui Flow Monitoring Point is located at the border post between Mali and Mauritania.

At this Flow Monitoring Point, data collectors identify outgoing flows of migrants traveling to Mauritania or Morocco. Some of them say they want to gather enough savings to continue their journey to Europe. Many women go to Mauritania, sometimes accompanied by their babies, to work as housekeepers. This explains the high number of women and children under five.

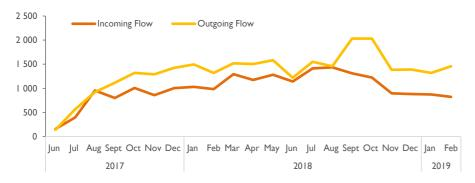
A large number of incoming migrants who had transited through Mauritania, or were deported from Mauritania and were returning to Mali or to their countries of origin, were also identified at this FMP. Most expelled individuals obtain a pass and return to Mauritania.

During the reporting period, the vast majority of migrants identified at Gogui FMP were from Mali.

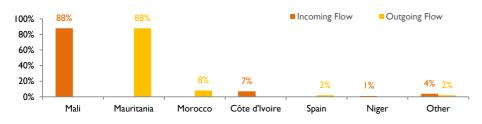
Most outgoing migrants reported either Mauritania, Morocco, or Spain as their intended final destination.

During the reporting period, 2,281 migrants were recorded at this FMP (Incoming flow: 822; Outgoing flow: 1,459).

MONTHLY FLOWS OF INDIVIDUALS OBSERVED SINCE THE FMP WAS INSTALLED

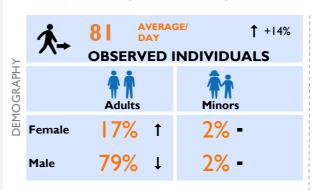


MAIN INTENDED FINAL DESTINATIONS



TRAVELERS' PROFILE

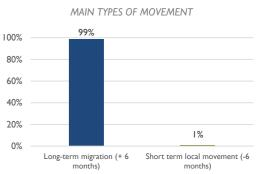
(Data obtained through direct observation and during interviews with bus drivers and bus station managers. Variations calculated from previous month's data.)



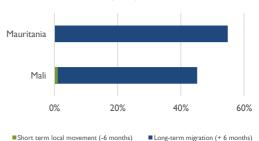
S		1.8%	CHILDREN UNDER 5 YEARS OLD	1	-0.3%
ABILITIE	N	0%	ELDERLY PERSONS	1	-0.1%
VULNERABILITIE		0%	PERSONS LIVING WITH A MENTAL OR PHYSICAL DISABILITY	-	
>	•	0%	PREGNANT WOMEN	ļ	-0.1%

	MAIN NATIONALITIES	%	VARIATION
	Mali	80%	+1%
	Côte d'Ivoire	10%	-
	Senegal	2%	-
	Guinea-Conakry	2%	-
	Niger	1%	-1%
1	Other	5%	-
)			

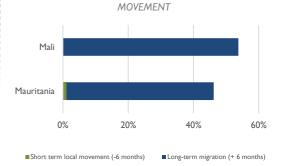
DESTINATION OF MIGRANTS	%	VARIATION
Mauritania	66%	+6%
Mali	34%	-6%
Other	0%	-



COUNTRY OF DEPARTURE OF OBSERVED MOVEMENTS BY TYPE OF MOVEMENT



NEXT DESTINATIONS OF OBSERVED MOVEMENTS BY TYPE OF





TRAVELERS' PROFILE

(Data obtained through direct observation and during interviews with bus drivers and bus station managers. Variations calculated from previous month's data.)

The Benena Flow Monitoring Point is located at a border post between Mali and Burkina Faso, in the Segou region.

At this Flow Monitoring Point, data collectors observe outgoing flows of migrants who intend to travel to West African, North African and European countries after having transited through Mali, Burkina Faso and Niger, as well as incoming migrants entering Mali after having transited through Burkina Faso.

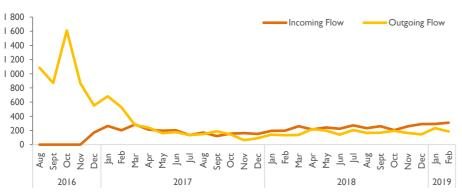
During the reporting period, the vast majority of migrants identified at Benena were Nigerians, followed by nationals of Togo, Burkina Faso, Mali, and Guinea.

Most outgoing migrants reported either Nigeria, Togo, Gabon, Equatorial Guinea or Italy as their intended final destination.

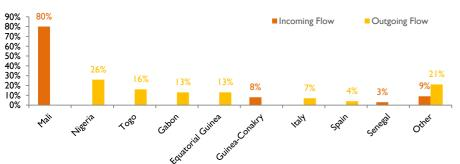
During the reporting period, 497 migrants were recorded at this FMP (Incoming flow: 310; Outgoing flow: 187).

The information collected at this FMP shows a notable number of migrants, including many women and girls. A number of them reported traveling to Mali to work in the mining regions, as well as in other sectors.

MONTHLY FLOWS OF INDIVIDUALS OBSERVED SINCE THE FMP WAS INSTALLED



MAIN INTENDED FINAL DESTINATIONS

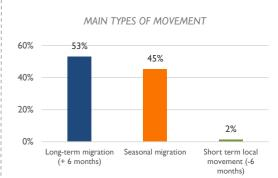


≻	⅓ →	18 AVERA DAY OBSERVED	T +6%
DEMOGRAPHY		Adults	Minors
DEM	Female	40% -	1%↓
	Male	58% -	% †

S		0.2%	CHILDREN UNDER 5 YEARS OLD	1	+0,2%
/B/L/T/IE	M	0%	ELDERLY PERSONS	-	
ULNERA		0%	PERSONS LIVING WITH A MENTAL OR PHYSICAL DISABILITY	-	
\leq	P	0%	PREGNANT WOMEN	-	
	VULNERABILITIES	VULNEKABILLI IES	%0 % % % % % % % % % % % % % % % % % %		0% ELDERLY PERSONS PERSONS LIMING WITH A MENTAL OR PHYSICAL DISABILITY

	MAIN NATIONALITIES	%	VARIATION
	Nigeria	31%	-2%
	Togo	15%	+2%
	Burkina Faso	12%	+3%
	Mali	10%	-2%
OLS HINA HOINS	Guinea-Conakry	9%	+3%
CES	Other	23%	-4%
_			

S			
GINS	DESTINATION OF MIGRANTS	%	VARIATION
ORI	Mali	65%	+9%
	Burkina Faso	35%	-9%
	Other	0%	-

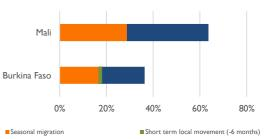


COUNTRY OF DEPARTURE OF OBSERVED MOVEMENTS BY
TYPE OF MOVEMENT



■ Long-term migration (+ 6 months)

NEXT DESTINATIONS OF OBSERVED MOVEMENTS BY TYPE OF MOVEMENT





■Long-term migration (+ 6 months)



TRAVELERS' PROFILE

(Data obtained through direct observation and during interviews with bus drivers and bus station managers. Variations calculated from previous month's data.)

The Heremakono Flow Monitoring Point is located at a border post between Mali and Burkina Faso, in the Sikasso region.

At this Flow Monitoring Point, data collectors observe outgoing flows of migrants who intend to travel to West African, North African and European countries after having transited through Mali, Burkina Faso and Niger.

During the reporting period, the vast majority of migrants identified at Heremakono were nationals of Mali, Burkina Faso, Guinea, Senegal, and Côte d'Ivoire.

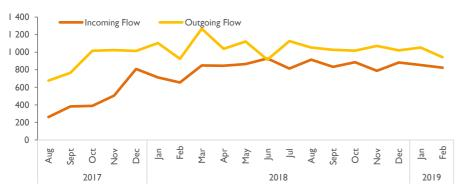
Most outgoing migrants reported either Algeria, Spain, Libya, or Italy, as their intended final destination.

The majority of incoming migrants were returning to their countries of origin.

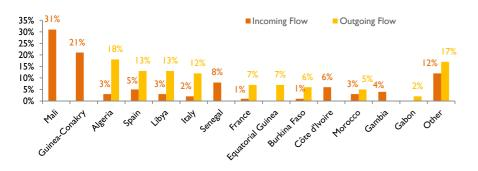
During the reporting period, 1,764 migrants were recorded at this FMP (Incoming flow: 823; Outgoing flow: 941).

The information collected at this FMP shows a notable number of migrants, including many women and girls, who say they came to Mali to work, among others, in the mining regions.

MONTHLY FLOWS OF INDIVIDUALS OBSERVED SINCE THE FMP WAS INSTALLED



MAIN INTENDED FINAL DESTINATIONS

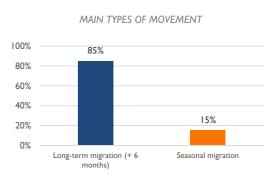


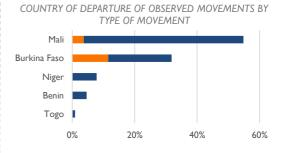
!	63 AVERA OBSERVED	NGE/ ↑ +3%
Female	Adults	Minors
Female	10% ↓	1% -
Male	78% ↓	 % ↑

SE		0.9%	CHILDREN UNDER 5 YEARS OLD	ţ	-0.6%
BILITIE	M	0%	ELDERLY PERSONS	-	
VULNERABILITIES		0%	PERSONS LIVING WITH A MENTAL OR PHYSICAL DISABILITY	-	
>		0.2%	PREGNANT WOMEN	1	-0.1%

	MAIN NATIONALITIES	%	VARIATION
	Mali	20%	-3%
	Burkina Faso	14%	+5%
SNO	Guinea-Conakry	14%	-1%
DESTINATIONS	Senegal	9%	-2%
Ŋ	Côte d'Ivoire	8%	-
DES	Other	35%	+1%
AND I			

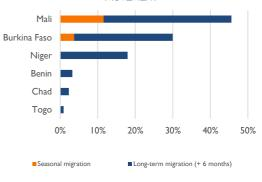
5			
GINS	DESTINATION OF MIGRANTS	%	VARIATION
OR	Mali	47%	+1%
	Niger	18%	+7%
	Burkina Faso	30%	-9%
	Other	5%	+1%





NEXT DESTINATIONS OF OBSERVED MOVEMENTS BY TYPE OF MOVEMENT

■Long-term migration (+ 6 months)







■Seasonal migration



TRAVELERS' PROFILE

The capital city of Bamako is a major transit point for migrants travelling to West and North African countries.

In Bamako, migrant flows are recorded at bus stations where data collectors primarily observe migrants travelling to Gao or Timbuktu, as well as to border areas on their way to neighbouring countries such as Mauritania and Burkina Faso.

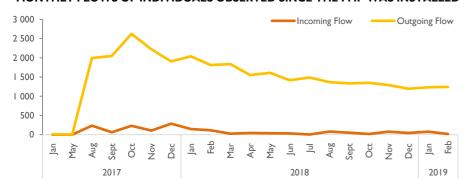
Most outgoing migrants reported either Algeria, Italy or Spain as their intended final destination.

During the reporting period, the vast majority of migrants identified at the Bamako FMP were from Guinea-Conakry, Mali, Gambia, Senegal, and Côte d'Ivoire.

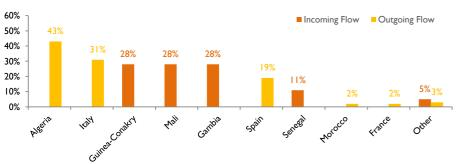
According to the information received from data collectors, migrants from Côte d'Ivoire transit through Sikasso, where they then travel to Mopti, bypassing Bamako. This explains the low number of Ivorian nationals observed at the Bamako FMPs. In addition, Malian nationals traveling to Northern Mali often hide their intentions, making it difficult to assess the number of Malians migrating out of the country.

During the reporting period, 1,263 migrants were recorded at this FMP (Incoming flow: 18; Outgoing flow: 1,245).

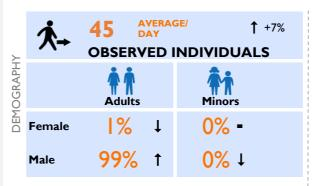
MONTHLY FLOWS OF INDIVIDUALS OBSERVED SINCE THE FMP WAS INSTALLED



MAIN INTENDED FINAL DESTINATIONS



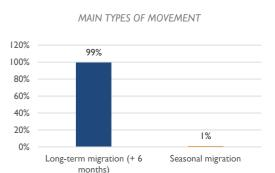
(Data obtained through direct observation and during interviews with bus drivers and bus station managers. Variations calculated from previous month's data.)



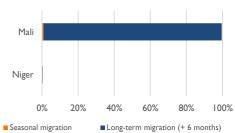
	0%	CHILDREN UNDER 5 YEARS OLD	1	-0.1%
N	0%	ELDERLY PERSONS	-	
	0%	PERSONS LIVING WITH A MENTAL OR PHYSICAL DISABILITY	-	
•	0%	PREGNANT WOMEN	-	

MAIN NATIONALITIES	%	VARIATION
Guinea-Conakry	38%	-
Mali	20%	-3%
Gambia	13%	+4%
Senegal	12%	-
Côte d'Ivoire	6%	+1%
Other	11%	-2%
	Guinea-Conakry Mali Gambia Senegal Côte d'Ivoire	Guinea-Conakry 38% Mali 20% Gambia 13% Senegal 12% Côte d'Ivoire 6%

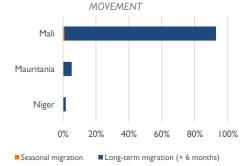
DESTINATION OF MIGRANTS	%	VARIATION
Mali	93%	+6%
Niger	1%	-1%
Mauritania	5%	-3%
Other	1%	-2%







NEXT DESTINATIONS OF OBSERVED MOVEMENTS BY TYPE OF







FLOW MONITORING POINTS

Page 13

WHAT IS FLOW MONITORING?

Flow Monitoring is a component of IOM's Displacement Tracking Matrix (DTM). It has been developed to track migrant flows (groups or individuals) through data collection carried out at key points of origin, transit and/or destination. The purpose of Flow Monitoring is to provide regularly updated information on the scale and profiles of population movements (migrants, internally displaced persons, returnees, etc.) through specific locations. The information and analysis provided through the flow monitoring methodology also helps to better understand and define shortcomings and priorities in the provision of assistance along the displacement/ migration routes. The purpose of Flow Monitoring is not to replace border monitoring or border surveillance. Data collected by IOM flow monitoring exercises does not replace government border controls and should not be interpreted as such.

A BETTER UNDERSTANDING OF MIGRATION FLOWS - A REGIONAL INITIATIVE IN WEST AFRICA

Monitoring population movements in West and Central Africa represents an important regional initiative. It allows for a better understanding of intentions, trends, routes, and risks as well as demographic and socio-economic profiles of migrants. It serves as a common source of data contributing to inform policymaking by authorities in countries of origin, transit and destination. IOM aims to install over thirty of these flow monitoring points throughout the West and Central African region to assist in reducing the operational challenges of migration; advance understanding of migration issues; encourage social and economic development through migration; and uphold the human dignity and well-being of migrants.

METHODOLOGY Flows Monitoring of Populations (FMP) is an investigative work that aims to highlight areas that are particularly vulnerable to cross-border and intraregional migration. Areas of high mobility are identified across the country. DTM teams then work at the local level to identify strategic transit points. Trained agents collect data from key informants at the flow monitoring point: the latter may be bus station staff, police or customs officials, bus drivers or migrants themselves. A basic questionnaire mixed with direct observations allows to collect disaggregated data by gender and nationality. In Mali, ten data collection points are active in the regions of Gao, Timbuktu, Kidal, Menaka, Mopti, Sikasso, Segou, Kayes and the district of Bamako. Daily data collection is performed in the FMPs.

LIMITATIONS The data used in this analysis are estimates and represent only a part of the existing flows in Mali. The geographic and temporal coverage of these surveys is partial insofar as the flow monitoring activities do not cover some private bus stations existing in the various cities including Gao, Timbuktu, Kidal, Menaka, Mopti and Bamako. The data on the final destinations of migrants are obtained based on their declaration and must be taken with caution because they indicate only an intention. The data on the vulnerabilities are based on direct observations of the enumerators and must be taken only for information.

All data included in this report is based on estimations. IOM expressly disclaims all warranties of any kind, whether express or implied, including, but not limited to, the appropriateness, quality, reliability, timeliness, accuracy or completeness of the data included in this report.





