

#### **IOM NIGERIA**

FLOOD RAPID NEEDS ASSESSMENT - KANO STATE (18 November 2022)



### **KEY HIGHLIGHTS**



The rainy season in Nigeria typically occurs annually with the greatest concentration of precipitation between the months of June and September. Many states in Nigeria have been affected by unprecedented heavy rainfalls and floods have devastated various communities. Infrastructure, crops, and shelters have been damaged which led to decimated livelihoods and the displacement of numerous households. Over the past months, climate variability and the release of excess water from the Lagdo dam in northern Cameroon, have worsened the flood situation and has resulted in a renewed situation of widespread displacement across Nigeria.<sup>1</sup>

Between 28 October and 1 November 2022, DTM, in collaboration with the National Emergency Management Agency (NEMA), the Kano State Emergency Management Agency (KNSEMA) and the Nigerian Red Cross Society (NCRS) identified 100 locations in 18 LGAs in Kano State that were affected by the floods and/or received IDPs that are currently displaced as a result of the floods. Through a network of 34 key informants and field focal points, and in close coordination with other humanitarian partners and local authorities on the ground, DTM conducted assessments in these locations to inform the humanitarian community of the main needs, vulnerabilities and mobility intentions of the affected population.

## FINDINGS

In the eighteen (18) Local Government Areas (LGAs) of Kano state that were assessed, DTM identified 97,752 individuals in 17,142 households that were affected by the floods. These individuals included both IDPs that were displaced as a result of the floods and residents impacted by the floods but remained in their communities.



<sup>1</sup> IOM Displacement Tracking Matrix, Nigeria Flood Map Overview as of 24 October 2022 (October 2022)



# LGAs AFFECTED BY FLOODS



The depiction and use of boundaries, geographic names, and related data shown on maps and included in this report are not warranted to be error-free, nor do they imply a judgment on the legal status of any territory or any endorsement or acceptance of such boundaries by IOM.

Wudil LGA recorded the highest number of affected persons with 18,634 individuals or 19 per cent of the affected population in the State. Wudil was followed by Ajinji LGA with 14,496 individuals or 15 per cent of the affected population. Meanwhile, Rano LGA had 850 individuals or 1% and was the least affected LGA.

Twenty-three per cent (23%) of the houses of the affected population were either partially damaged (21%) or completely damaged (2%).

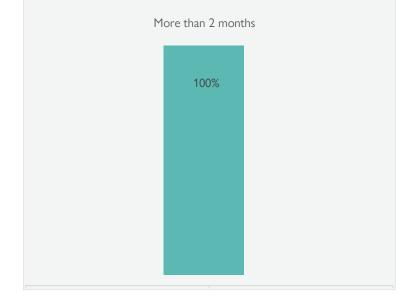
Click on the link below to download other maps on the flood situation in Kano state. MAP OF IDP POPULATION IN KANO STATE



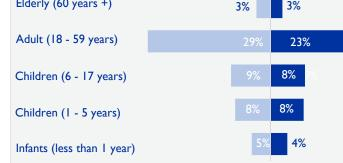




#### Fig 1.2 TIME SINCE DISPLACEMENT



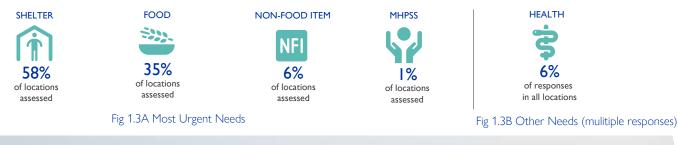
#### Fig I.4 DEMOGRAPHIC BREAKDOWN 54% female Fig I.4 DEMOGRAPHIC BREAKDOWN 54% female 3%



To see more comprehensive data on the locations affected, click here

NEEDS

Shelter was the most urgent need of the affected population as reported in 60 locations . Shelter was followed by food, mentioned in 35 per cent of the locations (or 34 locations), and non-food items (NFI) was mentioned in 6 per cent of the locations (or 5 locations) as the third most urgent needs. Among other needs, health related services was the one reported from all the locations (fig 1.3 B).





To see more comprehensive data on most urgent needs for each of the locations affected, click here





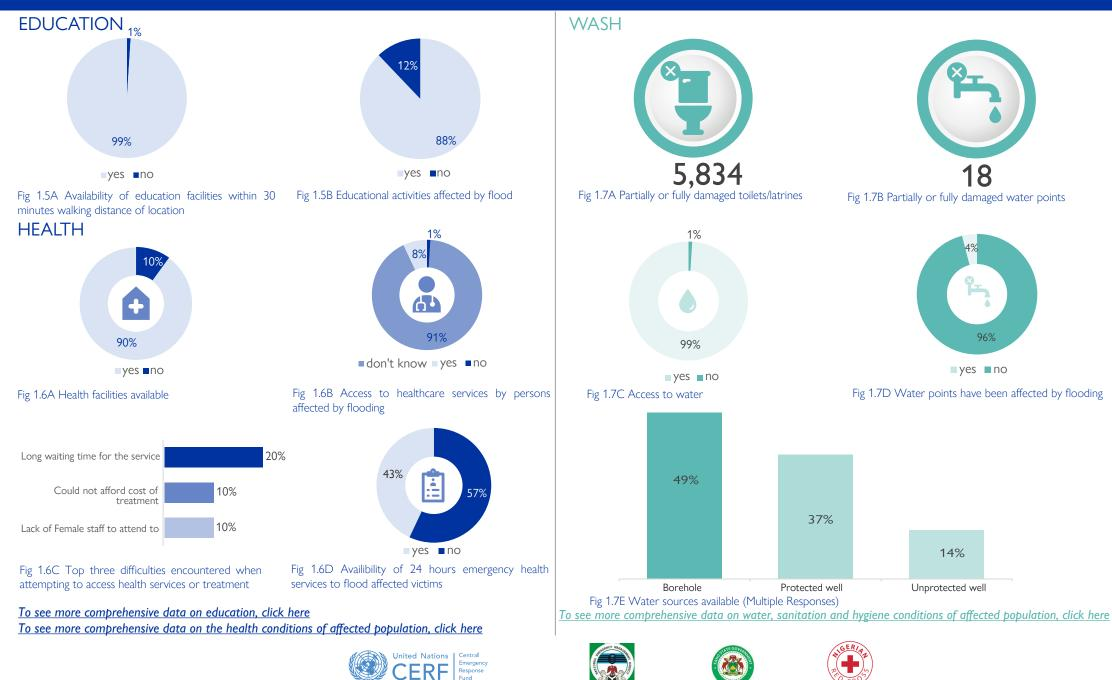


www displacement.iom.int/nigeria

United Nations CERF **IOM NIGERIA** 

ISPLACEMENT RACKING MATRIX FLOOD RAPID NEEDS ASSESSMENT - KANO STATE (18 November 2022)







 $\mathbf{X}$ 

www displacement.iom.int/nigeria

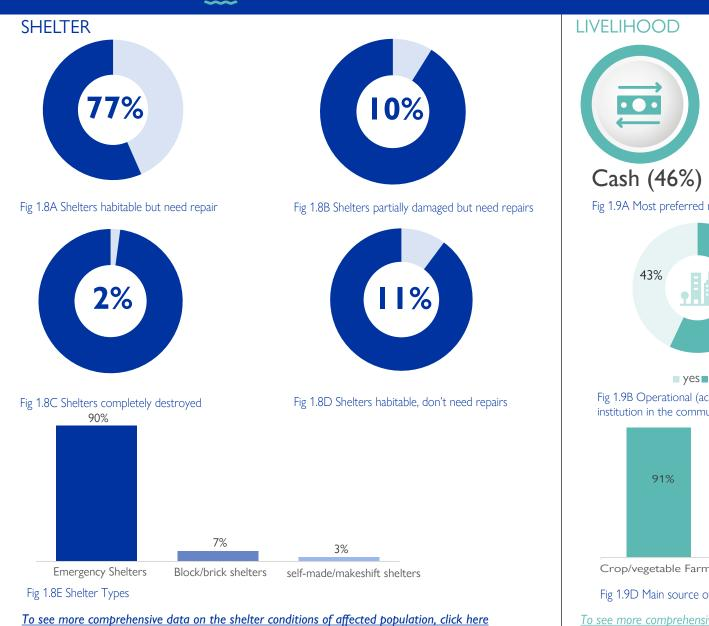
www dtm.iom.int/nigeria

**IOM NIGERIA** 

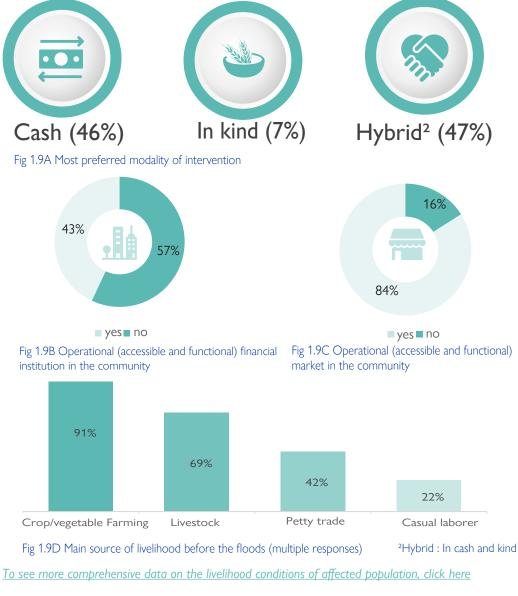


## FLOOD RAPID NEEDS ASSESSMENT - KANO STATE (18 November 2022)





United Nations CERF











#### Table 1. Number of persons displaced and persons affected by floods in Kano State\*

GA	Location	Displaced persons	Affected persons
	Ajingi		243
	Balare		192
	Chula		50
	Dabi		48
	Dundum		170
Ajingi	Gafasa		71
	Gurduba		310
	Kara Makama		210
	Kunkurawa		105
	Toranke	65	
Total		65	
Albasu	Albasu Cikin Gari		205
	Batayya		98
	Daho	53	
	Faragai		186
	Tsangaya		134
Total	Toungaya	53	
Total	Anadariya		525
Bebeji	RAHAMA		152
	Wasilla Tiga		72
Total	wasila liga		749
TOLAT	Kafas Fada	36	
Dambatta	Kofar Fada	29	
	Laying Tafasa Unguwar Abdussalam	25	64
	Unguwar Barde	34	
<b>T</b> + 1	Unguwar Utu	401	
Total		500	
	Danbagina	650	
Dawakin Kudu	Jigawar Gano		160
	Makole		245
Total		650	
	Chiranchi	370	
Gaya	Gamarya		53
	Gamoji		8
	Kademi		55
	Kazurawa		81
	Maimakawa		9
	Saya Saya	395	
	Shagogo		28
	Wudilawa		31
Total		765	
Gezawa	Getso		398
Gwale	Diso		4
	Dorayi		97
	Gwale cikingari		5
	Mandari quarters		28
	Sani mainagge		28
Total			162
Gwarzo	Kafar fada		25
	Kara		18
	Kutama		181
	Lakwaya		163
Total			388
	Cikin gari		69
Kunchi	Hugungumai		43
	Malikawa		8
	Shuwaki Cikin gari		60
otal			181

	Dan Hassan		825
	Dukawa		300
	Gandutse cikin gari		150
Kura	Sabon Gari Gandutse		68
Kara	ungwar Arewa		10
	Ungwar Kudu		9!
	Ungwar Rimi		90
	Zango Gundutse		105
Total			410
	Kantama		60
Minjibir	Kunya	30	672
	Tsakiya Cikin gari	5	
Total		35	190
Rano	Gada		12
	Rurum Sabon Gari		20
	Rurum Tsohon Gari		30
	Sabuwar Kaura		15
	Tashar Idi		8
Total			85
10001	Aljawa koya		40
	Faruruwa		40
	Kadami		25
	Kadami Karofi		25
Shanono			
	Kokiya		30
	Leni		59
	Sabongarin shanono		110
	Tsaure		42
Total			236
	Garin Burte	58	13
Tsanyawa	Ra'ayi		17
roanyana	Yakanawa	13	75
	Yan kare		100
Total		71	205
	Bachirawa		125
	Dakunkuru		125
	Inkyan		300
Ungogo	Rangaza		300
	Yadakunya	60	
	Zango Marikita		130
	Zaura Babba	23	29
Total	20000	83	1039
	Gishiri Wuya	65	1835
Warawa	Laraba Gadon Sarki		217
Total			397
TUtal	Masama	102	90
	Masama	102	
	Dugurawa		149
Wudil	Fanhale		62
	Fauda	400	27
	Faudan	468	
	Gaban komai	60	51
	Goda	120	
	Goribobi	222	90
	Katai	738	271
	kofar Yamma		36
	Lajawa	144	91
		126	61
	Magangara		
	Magangara Makera		
	Makera	138	180
	Makera Michika		180 115
	Makera Michika Tsibiri	138	180 115 162
	Makera Michika Tsibiri Yan audu	138	1800 1152 1620 678
Tetel	Makera Michika Tsibiri	138 126 90	180 115: 162 67 180
Total Srand Total	Makera Michika Tsibiri Yan audu	138	1800 1152 1620 673 1800 1863

\* National Emergency Management Agency (NEMA), Data on flood-affected persons in Kano State







